City of Mississauga

Corporate Report



Date: December 11, 2018

Originator's file: OZ 17/001 W2

To: Chair and Members of Planning and Development Committee

From: Andrew Whittemore, M.U.R.P., Commissioner of Planning and Building

Meeting date: 2019/01/14

Subject

PUBLIC MEETING INFORMATION REPORT (WARD 2)

Applications to permit a four storey retirement building and a five storey seniors apartment building

2132 Dundas Street West and 2630 Fifth Line West Southwest corner of Dundas Street West and Fifth Line West

Owner: Devonshire Erin Mills Inc.

File: OZ 17/001 W2

Bill 139

Recommendation

That the report dated December 11, 2018, from the Commissioner of Planning and Building regarding the applications by Devonshire Erin Mills Inc. to permit redevelopment of the property with a four storey retirement building and a five storey seniors apartment building, under File OZ 17/001 W2, 2132 Dundas Street West and 2630 Fifth Line West, be received for information.

Background

The applications have been deemed complete and circulated for technical comments. The purpose of this report is to provide preliminary information on the applications and to seek comments from the community. The report consists of two parts, a high level overview of the application and a detailed information and preliminary planning analysis (Appendix 1).

PROPOSAL

The site known as The Erinview is currently used as long term care and retirement facility. It is going through a multi-phase redevelopment. The first phase is currently under construction and consists of a new four storey retirement home. The applicants are proposing to demolish the remainder of the building and construct a five storey seniors apartment building and two storey amenity space that connects the two buildings. The Official plan amendment and rezoning applications are required to permit the development and will provide policies and regulations for

Originator's file: OZ 17/001 W2

the entire site. At full build out the project will contain a total of 138 units (61 retirement units and 77 seniors independent apartment units).

The application proposes to retain the Residential Medium Density designation but will add a special site policy to permit the proposed five storey independent seniors apartment building, retirement residence and density (as measured by Floor Space Index) of 1.59 for the entire site. The zoning by-law will be amended as the current zone on the property, **RM4-23** (Townhouse Dwellings) – Exception zone only permits a long-term care building and a retirement building.

Comments

The property is located at the southwest corner of Dundas Street West and Fifth Line West within the Sheridan Neighbourhood Character Area. A range of uses are found in the immediate area, including detached homes, Christ Our King Lutheran Church, commercial uses (e.g. gas stations, auto repair, furniture store) and a Peel Regional Police Station. The site is currently occupied by a three storey long term care building. The portion of the building occupied by the retirement residence has been demolished and the first phase of the redevelopment is under construction.





2018/12/11

3

Originator's file: OZ 17/001 W2

Image of existing conditions (facing southwest)



Applicant's rendering of elevations



North Facing Elevation along Dundas Street West



East Facing Elevation along Fifth Line West

2018/12/11

4

Originator's file: OZ 17/001 W2

LAND USE POLICIES AND REGULATIONS

The relevant policies of Mississauga Official Plan are consistent with the *Provincial Policy Statement* (PPS), *Growth Plan for the Golden Horseshoe* (Growth Plan) and Region of Peel Official Plan (ROP). The *Greenbelt Plan* and *Parkway Belt Plan* policies do not apply. The proposed development is generally consistent with the PPS and conforms to the Growth Plan and the ROP.

Additional information and details are found in Appendix 1, Section 6.

AGENCY AND CITY DEPARTMENT COMMENTS

Agency and department comments are summarized in Appendix 1, Section 9.

Financial Impact

All fees paid by developers are strictly governed by legislation, regulation and City by-laws. Fees are required to be paid prior to application approval, except where otherwise may be prescribed. These include those due to the City of Mississauga as well as any other external agency.

Conclusion

Most agency and City department comments have been received. The Planning and Building Department will make a recommendation on this project after the public meeting has been held and the issues have been resolved.

Attachments

A Whitemore

Appendix 1: Detailed Information and Preliminary Planning Analysis

Andrew Whittemore, M.U.R.P., Commissioner of Planning and Building

Prepared by: Paul Stewart, Development Planner

Detailed Information and Preliminary Planning Analysis

Owner: Devonshire Erin Mills Inc.

Table of Contents

1.	Site History	2
2.	Site Context	3
3.	Neighbourhood Context	4
	Demographics	4
	Other Development Applications	4
	Community Services	4
4.	Project Details	5
	Concept Plan and Elevations	6
5.	Community Comments	7
6.	Land Use Policies and Regulations	8
	Excerpt of Sheridan Neighbourhood Character Area Land Use	8
	Existing Zoning and General Context	g
	Summary of Applicable Policies	10
	Existing and Proposed Mississauga Official Plan Designation for the Subject Site	11
	Existing Designation	11
	Proposed Designation	11
	Provincial Policy Statement (PPS) and Growth Plan Analysis	11
	Consistency with Provincial Policy Statement 2014	11
	Conformity with <i>Growth Plan</i> 2017	16
	Region of Peel Official Plan	23
	Relevant Mississauga Official Plan Policies	24
	Existing and Proposed Zoning	30
7.	Section 37 Community Benefits (Bonus Zoning)	30
8.	School Accommodation	31
9.	Development Issues	31
	Development Requirements	33
	Other Information	33

1. Site History

- April 6, 1978- Committee of Adjustment approved a minor variance "A-61/78" to permit a Nursing Home, Medical Clinic and Retirement Home complex. The variance also increased the lot coverage and reduced parking standards for the property.
- June 20, 2007 Zoning By-law 0225-2007 came into force. The subject lands are zoned RM4-23 (Townhouse Dwellings – Exception Zone) which permits a Long-Term Care Building, and a Retirement Building.
- November 14, 2012 Mississauga Official Plan came into force except for those sites/policies which have been appealed. As no appeals have been filed, the policies of Mississauga Official Plan apply. The subject lands are designated **Residential Medium Density** in the Sheridan Neighbourhood Character Area.
- March 16, 2017 Committee of Adjustment approved a minor variance under file 'A' 24/17
 to permit a four storey retirement residence, representing Phase 1 of the redevelopment of
 the property, with reductions in the depth of the rear yard and landscaped area, an increase
 in the building height and permissions for temporary off-site parking on the adjacent church
 parking lot.
- June 15, 2017 Committee of Adjustment approved a minor variance under file 'A' 245/17
 to permit a retirement residence, representing Phase 1 of the redevelopment on the
 property, with reductions in separation distance between buildings, setbacks from waste
 enclosure, parking setback from street line, and in landscape buffer. The variances either
 recognize existing conditions or are temporary until Phase 2 is constructed.
- February 27, 2018 A site plan SP 17/010 W2 was approved for a four storey retirement residence, representing Phase 1 of the redevelopment of the property, which includes a stepback from the third to fourth storey for the portion of the building abutting single detached dwellings. Phase 1 is currently under construction.

2. Site Context

The property is located in the Sheridan Neighbourhood Character Area which is a predominately residential area. Within the immediate vicinity of the property there is a mix of uses, including detached homes, Christ Our King Lutheran Church, commercial uses (e.g. gas station, auto-repair, furniture store), and a Peel Regional Police Station.

The site fronts onto Dundas Street West which is an arterial road running from Toronto on the eastern border to Oakville on the west. Fifth Line is a minor collector road running from Sheridan Park Drive to the south and South Millway to the north. Miway routes 1, 101, 101A provide east-west bus service along Dundas Street. Miway route 13 provides north-south bus service along Erin Mills Parkway which is a short walk from the site.

Aerial image of the subject property

Southwest corner of Dundas Street West and Fifth Line West



Size and Use	
Frontages:	
Dundas Street West	81.1 m (266 ft.)
Fifth Line West	91.4 m (300 ft.)
Depth:	106.7 m (350 ft.)
Gross Lot Area:	1.02 ha (2.52 ac.)
Existing Uses:	Erinview Retirement Residence which is a three storey long-term care and retirement facility. The rear portion of the facility has been demolished and a new retirement residence is under construction as approved under file SP 17/010 W2.

File: OZ 17/001 W2

The surrounding land uses are:

North: Ethan Allen furniture store, Petro Canada gas station, Speedy Auto Service, and Peel

Region police station

East: Petro Canada gas station and detached homes

South: Detached homes

West: Lutheran Church and detached homes

Image of existing conditions facing southwest



3. Neighbourhood Context

Demographics

The subject property is located in a neighbourhood that is not proposed to grow substantially, although the property fronts onto Dundas Street which was subject to a transportation and planning study that looked at options to provide higher order transit and transit supportive development. The study was endorsed by Mississauga Council in June 2019. A potential bus rapid transit (BRT) stop is proposed at Erin Mills which is within 500 metres (1,640 ft.) of the site. The community has a significant seniors population with over 32 percent of the people being 70 years or older. In addition, nearly 70 percent of the private dwellings in the area are single-detached homes.

Other Development Applications

There are no active development applications in the immediate vicinity of the subject property.

Site plan applications have been approved for expansions at two business employment properties to the north of the subject property on Dunwin Drive. There is a rezoning application at 2625 Hammond Road to create 3 new lots, one open space block and a heritage home that has been appealed to the Ontario Municipal Board,

Community Services

This application will have minimal impact on existing services in the community.

4. Project Details

The applications are to revise the official plan and zoning by-law to permit the redevelopment of the property with a four storey retirement building and a five storey seniors apartment building. Access to the site will be provided from Fifth Line West, where the main entrance to the building is located, as well as from Dundas Street West.

The redevelopment is proposed in two phases. Phase 1 is to demolish a portion of the existing retirement dwelling located at the back of the site and construct a new retirement building of four storeys which will stepback after the third story. Phase 2 is to demolish the remainder of the existing building used for long-term care and construct a new five storey building to accommodate independent living senior's apartments fronting onto Dundas Street West and a new two storey entrance lobby and amenity space between the two buildings.

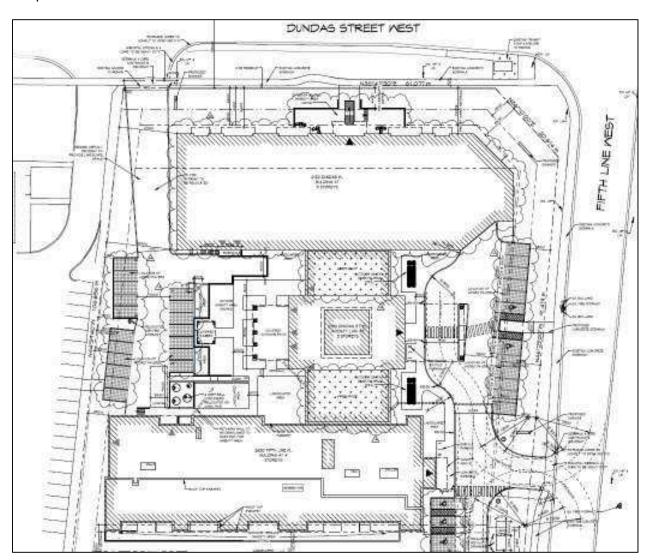
Phase 1 proceeded by way of a minor variance and site plan approval (building currently under construction) with Phase 2 proceeding through an official plan amendment and rezoning that will provide policies and regulations for the entire site. It is proposed that the development at full build out will contain 138 units.

Development Proposal			
Applications	Received: January 6, 2017		
submitted:	Deemed complete: I		
Developer/ Owner:	Devonshire Erin Mill	S	
Applicant:	Eldon Theodore MHBC Planning Lim	iited	
Number of units:	Type of Unit Long Term Care Retirement Units Seniors Independent Units Total	Phase 1 (partial buildout) 45 58 0	Phase 1&2 (full buildout) 0 (beds relocated to another site) 61 77
Existing Gross Floor Area:	10 272 m ² (110,570		100
Gross Floor Area At Full Buildout (Phase 1&2):	16 343 m ² (175,920 ft ²)		
Height:	Phase 1: 4 storeys, with a step back at the 3 rd storey Phase 2: 5 storeys, with a 2 storey entrance lobby that connects both phases		
Lot Coverage:	38.2%		
Floor Space Index:	1.59		
Landscaped Area:	36%		
Anticipated Population:	302* *Based on average household sizes for all apartment units (2.19) from the 2016 Census. Recognizing retirement and seniors units are unlikely to have more than 2 persons per unit, the actual population may be less than this figure.		

Development Proposal			
Parking: resident spaces visitor spaces Total	Required 124 15 139	Proposed 63 (retirement plus seniors apartments) 8 (seniors apartments) 71	
Green Initiatives:	 Green Roof on portion of the building that links the retirement building with the seniors independent uni building Reduced impervious areas Planting of native species 		

Concept Plan and Elevations

Proposed Site Plan



Elevations

North Facing Elevation along Dundas Street West



East Facing Elevation along Fifth Line West



5. Community Comments

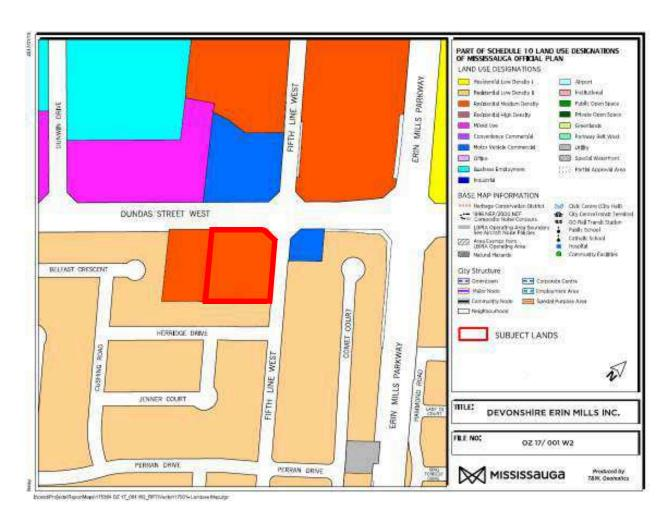
Community meetings were held in 2016 and 2017 pertaining primarily to the proposed Phase 1 development and associated Committee of Adjustment applications. With respect to the proposed development applications, a Community Meeting was held on November 21, 2017.

Comments made by the community are listed below. They will be addressed along with comments raised at the public meeting in the Recommendation Report, which will come at a later date.

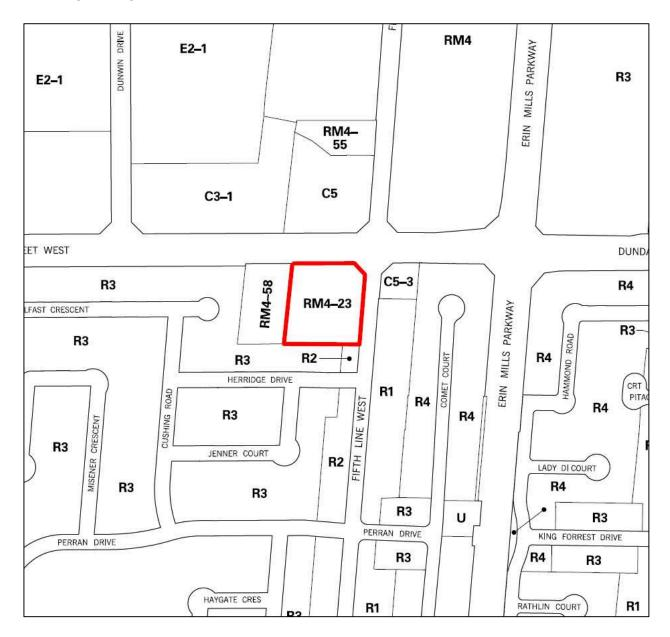
- How parking is being accommodated on site
- Concern with how the proposed five storey building will fit the low rise residential character of the area
- How Senior Independent Living units will function

6. Land Use Policies and Regulations

Excerpt of Sheridan Neighbourhood Character Area Land Use



Existing Zoning and General Context



Summary of Applicable Policies

The following table summarizes the applicable policy and regulation documents that affect these applications.

	Mississauga Official Plan (MOP)	
Policy	Policies	Proposal
Provincial Policy	The existing policies of MOP are	The proposed development is
Statement (PPS)	generally consistent with the PPS ¹ .	generally consistent with the PPS.
Growth Plan for the	The existing policies of MOP are	The proposed development is
Greater Golden	generally in conformity with the	generally in conformity with the
Horseshoe (Growth	Growth Plan ¹ .	Growth Plan.
Plan)	Growin nan .	Growth Flam.
Greenbelt Plan	n/a	n/a
Parkway Belt Plan	n/a	n/a
Region of Peel	The existing policies of MOP are	The proposed applications are
Official Plan	generally consistent with the ROP ¹ .	exempt from Regional approval and
		no Regional Official Plan Amendment
		(ROPA) is required.
Mississauga	The lands are located within the	The applicant is proposing to retain
Official Plan	Sheridan Neighbourhood Character	the Residential Medium Density
	Area and are designated Residential	designation but have site specific
	Medium Density which permits	permission to permit:
	townhouse dwelling and all forms of	 apartment dwelling
	horizontal multiple dwellings within an	 a maximum height of five
	FSI range of 0.5 - 0.75.	storeys
		 a Floor Space Index (FSI) of
	Neighbourhoods are intended to	1.59
	focus on residential uses and	The appropriateness of the
	associated services and facilities,	designation will be reviewed in
	where development should be	conjunction with the overall
	sensitive to the existing and planned	development applications.
	character.	
Zoning By-law 225-	The lands are currently zoned	A rezoning is proposed which would
2007	RM4-23 (Townhouse Dwellings) -	modify the RM4-23 (Townhouse
	Exception which only permits a Long-	Dwellings) – Exception zone to permit
	Term Care Building and a Retirement	the proposed development, including:
	Building.	 permission for Independent Senior
		Living apartment units;
		 maximum height 20 m and 5
		storeys;
		maximum FSI of 1.59;
		 minimum landscaped area of 35
		percent;
		 minimum depth of a landscaped
		buffer along any other lot line of
		1.929 m; and
		 minimum setback from surface
		parking spaces or aisles to any
		other lot line of 1.929.
		(source: based on Site Plan issued
		2018 07 06)

zoning will be reviewed in conjunction with the overall development	Policy	Mississauga Official Plan (MOF Policies	Proposal
			The appropriateness of the proposed zoning will be reviewed in conjunction with the overall development applications.

¹ The PPS, Growth Plan and Regional Official Plan include policies that emphasize the importance of integrating transportation and land use planning. Dundas Street is not currently identified as a Transit Supportive Corridor in the Growth Plan; however, the Dundas Connects Master Plan (endorsed on June 11, 2018 by the Planning and Development Committee) recommended Bus Rapid Transit and transit supportive intensification along this roadway.

Existing and Proposed Mississauga Official Plan Designation for the Subject Site Existing Designation

Residential Medium Density which permits townhouse dwelling and all forms of horizontal multiple dwellings within an FSI range of 0.5 - 0.75.

Proposed Designation

Residential Medium Density - Special Site to provide site specific permission for:

- apartment dwelling (seniors independent living, retirement)
- a maximum height of five storeys
- a Floor Space Index (FSI) of 1.59

The appropriateness of the designation will be reviewed in conjunction with the overall development applications and addressed in subsequent staff report.

Provincial Policy Statement (PPS) and Growth Plan Analysis Consistency with Provincial Policy Statement 2014

The *Provincial Policy Statement* 2014 (PPS) is issued under Section 3 of the *Planning Act* and all decisions affecting land use planning matters "shall be consistent" with the *Provincial Policy Statement*.

The following table has been prepared to demonstrate how MOP policies are consistent with relevant PPS policies (i.e. "Mississauga Official Plan Policies" column). In addition, the table provides a preliminary assessment as to how the proposed development is consistent with PPS and MOP policies (i.e. "OZ 17/001 W2 Consistency" column). Only key policies relevant to the applications have been included, and the table should be considered a general summary of the intent of the policies.

Official Plan Amendment No. 47 to MOP added and amended policies in the Official Plan so that it is consistent with the PPS. This amendment came into force on May 18, 2016.

Consistency Analysis

Provincial Policy	Mississauga Official Plan	07.47/004.14/0
Statement (PPS) 1.0 Building Strong Healthy	Policies (MOP)	OZ 17/001 W2 - Consistency
General Statement of Intent: Promoting efficient land use and development patterns are important to sustainable, liveable, healthy, resilient communities, protecting the environment, public health and safety and facilitating economic growth.	MOP provides for efficient land use patterns by recognizing that development and intensification will occur; however, the magnitude will vary in accordance with the City's urban hierarchy. (5.3 City Structure). Neighbourhood Character Areas may accommodate intensification that is sensitive to the existing and planned character and will include appropriate transition in use, built form, density and scale. (5.3.5 Neighbourhoods).	The proposed redevelopment represents intensification that promotes an efficient land use patterns. As part of the next staff report, the applications will be assessed with regard to whether the proposed built form represents sensitive infill.
1.1.1 Healthy, liveable and safe communities area sustained by: a) accommodating an appropriate range and mix of residential (including housing for older persons)	MOP recognizes the importance of providing suitable housing and a range of choices, including those with special needs such as the elderly (7.2 Housing). MOP recognizes the	The proposed redevelopment provides modernized retirement homes and additional rental units intended for seniors which responds to various policy directions. As the proposed development
e) promoting cost-effective development patterns and standards to minimize land consumption f) improving accessibility for	importance of encouraging compact development, managing change and directing growth to strategic and appropriate locations (5.1 Direct Growth).	includes retirement units and apartments for seniors, the development should advance creating an environment that is accessible.
persons with disabilities and older persons by identifying, preventing and removing land use barriers which restrict their full participation in society	MOP policies direct growth to locations where transit is available or planned (Section 5 Direct Growth), and meeting the housing needs of people of all ages, abilities and income groups (Section 7 Complete Communities).	The extent to which growth should be accommodated on the subject site, and the built form of the development is subject to further review and will be included in the next staff report.
1.1.3.2 Land use patterns within settlement areas shall be based on:a) Densities and a mix of land uses which:1. efficiently use land and resources	MOP policies recognize that Mississauga is at the end of its greenfield growth phase and new growth will be accommodated through redevelopment and intensification (5.0 Direct	The proposed redevelopment represents an intensified built form, going from 3 to 5 storeys along Dundas, which is a proposed higher order transit corridor.

Provincial Policy	Mississauga Official Plan	
Statement (PPS)	Policies (MOP)	OZ 17/001 W2 - Consistency
2. are appropriate for and efficiently use infrastructure and public service facilities 3. minimize negative impacts to air quality and climate change and promote energy efficiency 4. support active transportation 5. are transit supportive b) A range of uses and opportunities for intensification and redevelopment in accordance with criteria in 1.1.3.3	Growth). MOP policies recognize the City's urban system is comprised of a Green System, City Structure and Corridors (include higher order transit corridors). These policies provide for appropriate densities and mix of land uses and range of opportunities for intensification and redevelopement (5.0 Direct Growth). Dundas Street is identified in MOP as a Higher Order Transit Corridor and Intensification Corridor (Schedule 6). The City will be undertaking additional policy research to address higher order transit along Dundas Street.	Investment in the subject land will both support investment in transit but also provide transit options for seniors living in the development and for staff commuting to work. The appropriateness of the built form in achieving PPS and MOP policies will be assessed in the next staff report.
1.1.3.3 Planning authorities shall identify appropriate locations for intensification and redevelopment where it can be accommodated taking into account building stock, brownfields, availability of infrastructure and public service facilities required to accommodate projected needs.	MOP policies, including the Urban Hierarchy, address appropriate locations for intensification and redevelopment. Dundas Street has been identified as an Intensification Corridor (5.0 Direct Growth) which inpart recognizes the potential to accommodate investment in Higher Order Transit infrastructure. Although Neighbourhood Character Areas are not the focus for intensification, MOP policies recognize that this does not mean that they will remain static or that new development must imitate previous development patterns but be sensitive to existing and planned	The proposed development responds to intensification policies. Careful attention, however, is required to confirm appropriate scale and transitions to adjacent land uses. These issues will be discussed in the next staff report.

Provincial Policy	Mississauga Official Plan	
Statement (PPS)	Policies (MOP)	OZ 17/001 W2 - Consistency
	character (5.3.5 Neighbourhoods).	-
1.1.3.4 Appropriate development standards should facilitate intensification, redevelopment and compact form, while mitigating risks to public health and safety.	MOP contains policies that provide direction on appropriate standards to facilities intensification with respect to issues such as transition, sun/shadow impacts, compact urban realm and public realm (9.0 Desirable Urban Form).	The proposed development responds to intensification policies. Careful attention, however, is required to confirm appropriate scale and transitions to adjacent land uses. These issues will be discussed in the subsequent staff report.
	MOP includes policies that require development applications to provide appropriate height and built form transitions between sites and their surrounding area (9.2.1.10).	
	Dundas Street is an Intensification Corridor, however, MOP notes that not all segments are appropriate for intensification (5.4.12).	
	Where higher density uses within Neighbourhoods are directed to Corridors, development will be required to have regard for the character of the Neighbourhoods and provide appropriate transition in height, built form and density to the surrounding lands. (5.4.5).	
1.1.3.5 Planning authorities shall establish and implement minimum targets for intensification and redevelopment within built-up areas	As the City of Mississauga is fully urbanized (with the exception of a small amount of land along the western border) all development represent intensification.	The proposed development will help achieve growth targets, should it be determined to represent good planning with an appropriate built form.
	MOP notes that new growth will be accommodated through redevelopment and	

Dravingial Policy	Mississeres Official Dlan	
Provincial Policy	Mississauga Official Plan	07 17/001 W2 Consistency
1.4 Housing 1.4.1 Planning Authorities shall provide for an appropriate range and mix of housing that is affordable 1.4.3 Planning Authorities shall provide for an appropriate range and mix of housing types and densities by: b) permitting and facilitating all forms of housing required to meet the social, health and well-being requirements,	intensification within developed areas (Section 5.1). The policies throughout MOP provide direction and allow for intensification and official plan amendments. MOP notes that Mississauga will provide opportunities for: a. The development of a range of housing choices in terms of type, tenure and price b. The production of a variety of affordable dwelling types for both the ownership and rental markets c. The production of housing for those with special needs, such as housing for the	The proposed development will help improve the range and variety of housing in the City, should it be determined to represent good planning with an appropriate built form.
4.0 Implementation and Intelegeneral Statement of Intent: Provides direction on how the Provincial Policy Statement is to be implemented and interpreted. 4.2 Decisions of the council of a municipality shall be consistent with the Provincial Policy Statement 4.7 The Official Plan is the most important vehicle for implementation of the Provincial Policy Statement	rpretation As outlined in this table, the policies of Mississauga Official Plan are generally consistent with the relevant policies of the Provincial Policy Statement.	The applications for a retirement residence and seniors' apartment building are supportive of a number of PPS and MOP policies. However, the applications require further analysis with respect to density and built form. The applications will be evaluated based on all MOP policies and reported on in a subsequent staff report.

Conformity with Growth Plan 2017

The *Growth Plan for the Greater Golden Horseshoe* (Growth Plan) (2017) was issued under Section 7 of the *Places to Grow Act* and all decisions affecting lands within this area will conform with this Plan.

The following table has been prepared to demonstrate how MOP policies conform with the relevant Growth Plan *policies* (i.e. "Mississauga Official Plan Policies" column). In addition, the table provides a preliminary assessment as to how the proposed development conforms with the Growth Plan and MOP policies ("OZ 17/001 W2 – Conformity" column). Only key policies relevant to the applications have been included, and that table should be considered a general summary of the intent of the policies.

MOP was prepared and approved in accordance with the Growth Plan 2006. Mississauga is in the process of reviewing MOP policies to ensure conformity with the new Growth Plan 2017. The development applications have been reviewed against Growth Plan 2017 policy direction to ensure conformity.

Conformity Analysis

Growth Plan for the		
Greater Golden	Mississauga Official Plan	
Horseshoe	Policies (MOP)	OZ 17/001 W2 - Conformity
1.1 The Greater Golden Ho		
General Statement of	The policies of MOP will	The development applications
Intent:	accommodate growth within	represent growth within the
The Greater Golden	the existing urban boundary,	existing urban boundary.
Horseshoe plays an	helping to reduce sprawl.	
important role in	The policies provide a	Any potential issues associated
accommodating growth,	planning framework to	with accommodating additional
however, the magnitude of	address the challenges of	growth on the subject site will be
anticipated growth will	accommodating growth.	further evaluated based on
present challenges to		relevant policies and guidelines.
infrastructure, congestion,	Section 4 of MOP outlines the	
sprawl, healthy	City's Vision, and Guiding	
communities, climate	Principles which will help	
change and healthy	shape change that the	
environment	Growth Plan anticipates.	
	Greater Golden Horseshoe	
General Statement of	The Vision for Mississauga	The development applications,
Intent:	as outlined in Section 4 of	with its focus on seniors housing,
The Vision for the Greater	MOP, is that it will be a	will help increase the variety of
Golden Horseshoe is that it	beautiful sustainable city that	housing available in the city and
will be a great place to live,	protects it natural and cultural	responds to issue of social equity.
supported by a strong	heritage resources and its	The subject site's location on
economy, a clean and	established stable	Dundas Street is supportive of
healthy environment, and	neighbourhoods. The City	existing and future transit.
social equity, with an	will plan for a range of	
extraordinary waterfront.	mobility options and a variety	The appropriateness of the built

Growth Plan for the		
Greater Golden	Mississauga Official Plan	
Horseshoe	Policies (MOP)	OZ 17/001 W2 - Conformity
	of housing and community infrastructure to create distinct, complete communities.	form as it relates to implementing the Vision will be further evaluated.
1.2.1 Guiding Principles		
General Statement of Intent for this Section:	The Vision and Guiding Principles of the Growth Plan	The development applications are supportive of many Growth Plan
The policies of this Plan are	are incorporated into MOP,	principles; however, the manner
based on the following	including the following:	in which the applications
principles:		implement those principles will be
a. Complete	Section 5 – Direct Growth	evaluated against official plan
communities	(addresses prioritizing	policies and city guidelines.
b. Prioritize	intensification)	
intensification	Section 6 – Value the	
c. Provide flexibility to	Environment (addresses	
capitalize on new employment	protecting natural heritage and responding to climate	
opportunities	change)	
d. Support a range	Section 7 – Complete	
and mix of housing	Communities (addresses	
options	housing, cultural heritage and	
e. Integrate land use	complete communities)	
planning and	Section 8 – Creating a multi-	
investment in	modal City (addresses	
infrastructure	transportation infrastructure	
f. Provide different	and creating a multi-modal	
approaches to	transportation system)	
manage growth that	Section 9 – Building a	
recognize diversity of communities	Desirable Built Form (provides direction on how to	
g. Protect natural	accommodate growth within	
heritage, hydrologic,	intensification and non-	
landforms	intensification areas)	
h. Conserve and		
promote cultural		
heritage		
i. Integrate climate		
change		
considerations		
1.2.2 Legislative Authority	An illustrate of the control of the	As the desire and
General Statement of	As illustrated through this	As the decision on the
Intent: All decisions made on or	table, MOP generally conforms to the Growth Plan,	applications will occur after July 1, 2017, it must conform to the
after July 1, 2017 will	as it pertains to the proposed	Growth Plan 2017.
conform with this Plan	development.	GIOWIII I IAII ZUTI.
Comon with this right	dovolopilioni.	

Growth Plan for the		
Greater Golden	Mississauga Official Plan	
Horseshoe	Policies (MOP)	OZ 17/001 W2 - Conformity
1.2.3 How to Read this Plan		,
General Statement of	Relevant MOP policies have	The applications have been
Intent for this Section:	been reviewed in respect of	reviewed accordingly.
Outlines the relationship	the Growth Plan and other	
between the Growth Plan	planning documents.	
and other planning documents, and how to		
read the plan		
read the plan		
2. Where and How to Grow		I
2.1 Context		
General Statement of Intent: This Plan is about building compact and complete communities. Better use of land and infrastructure can be made by prioritizing intensification, building compact and complete communities, and increasing the modal share for transit and active transportation.	The MOP policies conform with the general intent, as summarized in the Vision and Guiding Principle section of the document (Section 4).	The applications are located within a built-up area of the City and will allow for better utilization of existing infrastructure. The applications focus intensification within an Intensification Corridor and help optimize the use of existing infrastructure and reduce the need for expansion of municipal services. Growth will be directed to an intensification corridor with future higher order transit. Provision of seniors' oriented housing supports housing needs and the creation of complete communities. It is important to ensure the manner in which these uses are planned and designed are appropriate and are subject to further analysis.
2.2 Policies For Where and	How To Grow	
2.2.1 Managing Growth	HOW TO GIOW	
General Statement of	MOP includes policies, as	Although located within an
Intent for this Section:	approved by the Region, that	Intensification Corridor the subject
Growth will be primarily	direct growth and	site is also located within a
directed to appropriate	intensification to appropriate	Neighbourhood Character Area,
locations that support	locations. The location within	which is not intended to be a
complete communities and	an Intensification Corridor	major focus of intensification.
infrastructure, as directed	while also being located	
by the upper tier	within a Neighbourhood	The next step in the planning
municipality.	Character (not intended to be	process will determine whether
	the focus of intensification)	the development applications are

	OZ 17/001 W2 - Conformity
MOP includes policies that t	accommodating growth in a built form that appropriately responds to the existing and planned character for the area.

Crowth Plan for the		
Growth Plan for the	Mississess Official Disc	
Greater Golden	Mississauga Official Plan	07.47/004.34/0.00.6
Horseshoe	Policies (MOP)	OZ 17/001 W2 - Conformity
Relevant Policies:	The Sheridan Neighbourhood	The proposed development will
 a. Growth should be 	is located within the existing	be evaluated against the
primarily directed to	built-up area that has access	applicable official plan policies.
settlement areas that:	to municipal infrastructure to	
 Are within the built 	accommodate the proposed	
boundary and have	development.	
planned municipal		
water and	Dundas Street is identified as	
wastewater systems	an Intensification Corridor	
and support	and is identified as a Higher	
complete	Order Transit Corridor	
communities	(Schedule 6 Long Term	
(2.2.1.2 a i, ii, iii)	Transit Network).	
ii. that are in	,	
delineated built-up	MOP Section 5 states that	
areas, strategic	Mississauga will integrate	
growth areas,	environment, land use, urban	
locations with	design and transportation	
existing or planned	planning objectives in order	
transit and public	to promote development	
service facilities	patterns that are sustainable.	
(2.2.1.2. c i, ii, iii, iv),	patterns that are sustainable.	
iii. that is generally	MOP includes policies that	
away from	address the creation of	
hazardous lands	complete communities.	
(2.2.1.2. e)	complete communities.	
(2.2.1.2.0)		
b. Integrated planning to		
manage forecasted		
growth will:		
i. Be supported by		
planning for		
infrastructure and		
public service facilities that		
consider the full life		
cycle cost and		
payment (2.2.1.3.b)		
ii. Provide direction for		
an urban form that		
will optimize		
infrastructure		
(2.2.1.3.c)		
iii. Support the		
environment		
(2.2.1.3.d)		
iv. Be implemented		
through a municipal		
comprehensive		

Growth Plan for the		
Greater Golden	Mississauga Official Plan	07.47/004 MO Comformation
Horseshoe	Policies (MOP)	OZ 17/001 W2 - Conformity
review (2.2.1.3.e)		
c. The <i>Growth Plan</i> will		
support the		
achievement of		
complete communities		
that		
i. Features a diverse		
mix of land uses		
ii. Improves social		
equity		
iii. Provides mix of		
housing options		
iv. Expands convenient		
access to		
transportation,		
public service		
facilities, open		
space, healthy food		
options		
v. Ensures high quality		
compact built form,		
attractive public		
realm, including		
open spaces,		
through site design		
and urban design		
vi. Mitigates climate		
change		
vii. Integrates green		
infrastructure		
2.2.2 Delineated Built-up A	reas	
Statement of Intent:	With the exception of a small	The development applications are
The majority of growth is	portion of land along the	supportive of the Growth Plan
directed to lands within the	western boundary of	intent to direct development within
delineated built-up area	Mississauga, the City is	the built-up area. However, the
(i.e. limits of the developed	within the delineated built-up	manner in which growth is
urban area identified by the	area.	accommodated on the site is
Minister of Municipal Affairs		subject to further review.
and Housing).		,
2.2.4 Transit Corridors and	Station Areas	
Statement of Intent:	Dundas Street is not	The development applications are
Given Provincial investment	identified in the Growth Plan	supportive of policies that direct
in higher order transit	as a transit priority corridor,	development to intensification
municipalities are to plan	and therefore MOP policies	areas that are transit supportive.
for "major transit station	do not have to address this	
areas on priority transit	issue.	

Owner 4h Di C		
Growth Plan for the Greater Golden Horseshoe	Mississauga Official Plan Policies (MOP)	OZ 17/001 W2 - Conformity
corridors" as identified on Schedule 5 of the Growth Plan (2.2.4.1)	However, MOP does identify Dundas as an intensification / higher order transit corridor and PDC endorsed the Dundas Connects master Plan.	
	MOP policies support intensification that is appropriate for the location. Intensification Areas (e.g. corridors and station areas) will be planned to reflect their role in the City Structure hierarchy (5.5.4).	
2.2.6 Housing		
General Statement of Intent: A range and mix of housing is to be provided, including affordable housing. A housing strategy prepared by the Region is an important tool that can be used.	Mississauga Council has recently approved a citywide affordable housing strategy that is currently being implemented. The strategy can be accessed at: http://www7.mississauga.ca/documents/pb/planreports/2017/Affordable Housing Strategy Appendix1&2-Web.pdf	The development applications propose 61 retirement units and 77 seniors independent units. The existing long-term care beds will be relocated.
Relevant Policies: a. The Region is responsible for preparing a housing strategy (2.2.6.1) b. Municipalities will support complete communities by accommodating growth forecasts, achieve minimum intensification targets, consider a range of housing options, and planning to diversify the housing stock. (2.2.6.2)	MOP policies provide opportunities for a range of housing choices, a variety of affordable dwellings, and production of housing for those with special needs such as the elderly (7.2.2).	The Region of Peel and the City of Mississauga are working together to address affordable housing issues. The proposed applications support this initiative by providing retirement and seniors independent apartment units to supplement the existing housing stock in the City.

Growth Plan for the		
Greater Golden	Mississauga Official Plan	
Horseshoe	Policies (MOP)	OZ 17/001 W2 - Conformity
5 Implementation		
Statement of Intent: Comprehensive municipal implementation is required to implement the <i>Growth Plan</i> . Where a municipality must decide on planning matters before its official plan has been updated it must still consider impact of decision as it relates to the policy of the plan.	MOP must conform with a hierarchy of policy and legislation at the federal, provincial, regional, and municipal level. In particular provincial policy initiatives provide strong direction for the growth management and development strategies found in MOP.	Not directly applicable, as these policies speak to broader planning matters including: interpretation, implementation and how to read the plan. Part 1.0 of the Mississauga Official Plan addresses many of these issues.
The policies of this section address implementation matters such as: how to interpret the plan, supplementary direction on how the Province will implement, co-ordination of the implementation, use of growth forecasts and targets, performance indicators and monitoring, interpretation of schedules and appendices.		

Region of Peel Official Plan

The Region of Peel approved MOP on September 22, 2011. The proposed development applications were circulated to the Region who has advised that in its current state, the applications meet the requirements for exemption from Regional approval. Local official plan amendments are generally exempt from approval where they have had regard for the *Provincial Policy Statement* and applicable Provincial Plans, where the City Clerk has certified that processing was completed in accordance with the *Planning Act* and where the Region has advised that no Regional official plan amendment is required to accommodate the local official plan amendment. The Region provided additional comments which are discussed in Section 9 of this report.

Relevant Mississauga Official Plan Policies

There are other policies in Mississauga Official Plan (MOP) that are also applicable in the review of these applications, some of which are found below.

	Specific Policies	General Intent
Section 5 – Direct Growth	5.1.4 5.1.7 5.1.9	Most of Mississauga's future growth will be directed to Intensification Areas.
	0.1.0	Mississauga will protect and conserve the character of stable residential Neighbourhoods.
		New development will not exceed the capacity of existing and planned engineering services, transit services and community infrastructure. Development proposals may be refused if existing or planned servicing and/or infrastructure are inadequate to support the additional population and employment growth that would be generated or be phased to coordinate with the provision of services and infrastructure.
Section 5.3.3 Neighbourhoods	5.3.5.1 5.3.5.2 5.3.5.3 5.3.5.5	Neighbourhoods will not be the focus for intensification and should be regarded as stable residential areas where the existing character is to be preserved.
	5.3.5.6 Schedule 1b	Residential intensification within Neighbourhoods will generally occur through infilling and the development of existing commercial sites as mixed use areas.
		Where higher density uses are proposed, they should be located on sites identified by a local area review, along Corridors or in conjunction with existing apartment sites or commercial centres.
		Intensification within Neighbourhoods may be considered where the proposed development is compatible in built form and scale to surrounding development, enhances the existing or planned development and is consistent with the policies of this Plan.
		Development will be sensitive to the existing and planned context and will include appropriate transitions in use, built form, density and scale.
		Identifies subject lands as being within the Neighbourhood Element of the Urban System – City Structure

	Specific	General Intent
	Policies	
5.4 Corridors & 5.5 Intensification Areas	Specific Policies 5.4 5.4.4 5.4.5 5.4.7 5.4.8 5.4.11 5.4.12 5.5.4 5.5.7 5.5.8 5.5.9 Schedule 1c and 2	Some Corridors have been identified as appropriate locations for intensification. Additional policies have been developed for Intensification Corridors to recognize their development potential. Development on Corridors should be compact, mixed use and transit friendly and appropriate to the context of the surrounding Neighbourhood Where higher density uses within Neighbourhoods are directed to Corridors, development will be required to have regard for the character of the Neighbourhoods and provide appropriate transitions in height, built form and density to the surrounding lands. Land uses and building entrances will be oriented to the Corridor where possible and surrounding land use development patterns permit. Corridors will be subject to a minimum building height of two storeys and the maximum building height specified in the City Structure element. Dundas Street has been identified as an intensification corridor. Not all segments of Intensification Corridors are appropriate for intensification. Planning studies for Intensification Corridors will identify appropriate locations for intensification and the appropriate densities, land uses and building heights
		Not all segments of Intensification Corridors are appropriate for intensification. Planning studies for Intensification Corridors will identify appropriate locations for intensification and the appropriate densities, land uses and building heights
		Intensification Areas will be planned to reflect their role in the City Structure hierarchy.
		A mix of medium and high density housing, community infrastructure, employment, and commercial uses, including mixed use residential/commercial buildings and offices will be encouraged. However, not all of these uses will be permitted in all areas.
		Residential and employment density should be sufficiently high to support transit usage. Low density development will be discouraged.
		Intensification Areas will be planned to maximize the use of existing and planned infrastructure.
		Identifies subject site a being within an Intensification Corridor

	Specific Policies	General Intent
Section 7 Complete Communities	7.1.1 7.2.1 7.2.2 7.2.8	Mississauga will encourage the provision of services, facilities and housing that support the population living and working in Mississauga. Mississauga will ensure that housing is provided in a manner that maximizes the use of community infrastructure and engineering services, while meeting the housing needs and preferences of residents. Mississauga will provide opportunities for: a. The development of a range of housing choices in terms of type, tenure and price b. The production of a variety of affordable dwelling types for both the ownership and rental markets c. The production of housing for those with special needs, such as housing for the elderly Design solutions that support housing affordability while maintaining appropriate functional and aesthetic quality will be
Section 9 Desirable Urban Form General	9.1 9.1.1 9.1.2 9.1.3 9.1.5 9.1.9 9.1.15	encouraged. Appropriate infill in both Intensification Areas and Non-Intensification Areas will help to revitalize existing communities by replacing aged buildings, developing vacant or underutilized lots and by adding to the variety of building forms and tenures. It is important that infill "fits" within the existing urban context and minimizes undue impacts on adjacent properties. Infill and redevelopment within Neighbourhoods will respect the existing and planned character. Development on Corridors will be consistent with existing or planned character, seek opportunities to enhance the Corridor and provide appropriate transitions to neighbouring uses. Urban form will support the creation of an efficient multi-modal transportation system that encourages a greater utilization of transit and active transportation modes. New development proposed on adjacent lands to existing or planned corridors and transportation facilities should be compatible with, and supportive of, the long-term purposes of the corridor and should be designed to avoid, mitigate or minimize adverse impacts on and from the corridor and transportation facilities

	Specific	General Intent
	Specific Policies	General Intent
Section 9 Desirable Urban Form -	9.2.1.9 9.2.1.10 9.2.1.28 9.2.1.29	Where the right-of-way width exceeds 20 m, a greater building height may be required to achieve appropriate street enclosure in relation to the right-of-way width.
Intensification Area		Appropriate height and built form transitions will be required between sites and their surrounding areas.
(includes Intensification Corridors)		Built form will relate to and be integrated with the streetline, with minimal building setbacks where spatial enclosure and street related activity is desired.
		Development will have a compatible bulk, massing and scale of built form to provide an integrated streetscape.
Section 9	9.2.2.3	While new development need not mirror existing development,
Desirable Urban Form	9.2.2.6	new development in Neighbourhoods will: • respect the scale and character of the surrounding area;
Non- Intensification		 minimize overshadowing and overlook on adjacent neighbours;
Area		 incorporate stormwater best management practices; and
(includes Neighbourhood)		 be designed to respect the existing scale, massing, character and grades of the surrounding area.
		 Development on Corridors will be encouraged to not locate parking between the building and the street; site buildings to frame the street and where nonresidential uses are proposed to create a continuous street wall; provide entrances and transparent windows facing the street for non-residential uses; support transit and active transportation modes; g. consolidate access points and encourage shared parking, service areas and driveway entrances;

	Specific Policies	General Intent
Section 9 Desirable Urban Form Various Policies That Address	9.3.1.3 9.3.1.8 9.5.1.1 9.5.1.2 9.5.1.3 9.5.1.5 9.5.1.9	Buildings and site design will be compatible with site conditions, the surrounding context and surrounding landscape of the existing or planned character area. Appropriate transition should be provided and have regard for various elements including sunlight, wind, privacy, overlook, skyviews. New development should contribute to creating a comfortable,
- Public Realm	9.5.2 9.5.3	safe environment for pedestrians with attractive streetscapes, respecting existing grades, and incorporating sustainable
MovementSiteDevelopment	9.5.4 9.5.5 9.5.6	measures such as stormwater best management practices.
- Buildings	44.0.5.5	Landa dasimatad Dasidantial Madisus Danaits will name it the
Section 11 Land Use	11.2.5.5 11.2.5.6 Schedule 10	Lands designated Residential Medium Density will permit the following uses: a. Townhouse dwelling, and b. All forms of horizontal multiple dwelling It should be noted that MOPA 84 deleted reference to horizontal multiple dwelling and revised Townhouse Dwelling to all forms of townhouse dwellings. MOPA 84 is currently under appeal.
		Lands designated Residential High Density will permit the following uses: a. Apartment dwelling
		The subject lands as identified as being designated Residential Medium Density

	Specific Policies	General Intent
Section 16 Neighbourhoods	16.1.1.1 16.1.1.2 16.22 (Sheridan)	For lands within a Neighbourhood, a maximum building height of four storeys will apply. Proposals for heights more than four storeys or different than established in the Character Area policies, will only be considered where it can be demonstrated to the City's satisfaction, that: a. an appropriate transition in heights that respects the surrounding context will be achieved; b. the development proposal enhances the existing or planned development; c. the City Structure hierarchy is maintained; and d. the development proposal is consistent with the policies of this Plan. The subject lands are identified on Map 16-22 Sheridan Neighbourhood Character Area as having an FSI range of 0.5 -
Section 19 Implementation	19.5.1	 This section contains criteria which requires an applicant to submit satisfactory planning reports to demonstrate the rationale for the proposed amendment as follows: the proposal would not adversely impact or destabilize the following: the overall intent, goals and objectives of the Official Plan; and the development and functioning of the remaining lands which have the same designation, or neighbouring lands; the lands are suitable for the proposed uses, and compatible with existing and future uses of surrounding lands; there are adequate engineering services, community infrastructure and multi-modal transportation systems to support the proposed application; a planning rationale with reference to Mississauga Official Plan policies, other relevant policies, good planning principles and the merits of the proposed amendment in comparison with the existing designation has been provided

Existing and Proposed Zoning

Existing Zone - RM4-23 (Townhouse Dwelling – Exemption) which permits only the following uses:

- 1) Long-Term Care Building
- 2) Retirement Building

Proposed Zoning Regulations		
Zone Regulations Permitted Uses	RA1 Zone Regulations (current RM4-23 Zoning requires that buildings comply with most RA1 Regulations) • Apartment	Proposed RM4-23 Exception Zone Regulations (see variances 'A' 24/17 and 'A' 245/17 for further modifications to RA1 zoning) Shall only be used for the
remitted Oses	 Apartment Long-Term Care Building Retirement Building 	following: 1) Long-Term Care Dwelling 2) Retirement Dwelling 3) Independent Seniors Apartments
Maximum Floor Space Index (FSI)	0.9	1.59
Maximum height (base zone information from RM4-23)	10.7 m (35.1 ft.) and 3 storeys	18.3 m (60 ft.) and 5 storeys
Off-street Parking - Long-Term Care Existing beds to be relocated from site - Retirement Dwelling: 61 units - Apartment Dwelling: 1 bachelor unit 64 one bedroom units 12 two bedroom units	Retirement Units: .50 spaces/unit Apartment Units - Bachelor 1.00 spaces/unit - One Bedroom 1.18 spaces/unit - Two Bedroom 1.36 spaces/unit Apartment Visitor .20 spaces/unit	Retirement & Apartments: .46 spaces/unit
Minimum Setback from surface parking space or aisles to a lot line	3.0 m (9.8 ft.)	1.9 m (6.3 ft.)
Minimum Landscape Area	40 percent	36 percent
Minimum depth of a landscape buffer along any other lot line	3.0 m (9.8 ft.)	1.93 m (6.3 ft.)
Note: The provisions listed are based on information provided by the applicant, which is subject to revisions as the applications are further refined		

7. Section 37 Community Benefits (Bonus Zoning)

Should these applications be approved by Council, staff will report back to Planning and Development Committee on the provision of community benefits as a condition of approval.

8. School Accommodation

The proposed retirement and seniors independent living units will not generate additional demand for school enrolment.

9. Development Issues

The following is a summary of comments from agencies and departments regarding the applications:

Agency / Comment Date	Comment	
Region of Peel (November 8, 2018)	We can advise that in its current state, Regional File OZ-17-001 meets the requirements for exemption from Regional approval.	
	There is an existing 400 mm (15.7 in.) watermain on Dundas Street West and an existing 250 mm (9.8 in.) watermain on Fifth Line West. There is an existing 250 mm (9.8 in.) sanitary sewer on Fifth Line West.	
	Servicing of this site may require municipal and/or private easements and the construction, extension, twinning and/or upgrading of municipal services.	
	The proposal contributes to complete communities and the site provides opportunity to further promote compact mixeduse built environment. As such increased height and a narrower driveway along Dundas Street is recommended.	
	The Region will provide front-end collection of garbage and recycling materials subject to conditions outlined in Waste Collection Design Standards. Deep well containers accepted by the Region include Earth Bins and Ecoloxia Bins.	
City Community Services - Fire and Emergency Services Division (April 25, 2017)	Fire has reviewed the applications from an emergency response perspective and has no concerns. Emergency response time to the site and water supply available are acceptable	
City Community Services Department – Parks and Forestry Division (March 20, 2017)	Tree removal permission will be required to injure or remove trees on private property depending on the size and number of trees. The tree removal application will be reviewed in conjunction with the site plan application.	
City Community Services Department – Park Planning Section (November 14, 2018)	The subject development site is approximately 530 m (1,739 ft.) from Don Gould Park (P - 386) which contains a play site. Further, Brookmede Park (P-078) is approximately 500 m (1,640 ft.) from the proposed development containing a play site, a mini soccer field and a toboggan hill.	
	Prior to the issuance of building permits cash-in-lieu for park or other public recreational purposes is required pursuant to Section 42 of the <i>Planning Act</i> (R.S.O. 1990, c.P. 13, as amended) and in accordance with City's Policies and By-laws.	

Agency / Comment Date	Comment
City Transportation and Works Department (November 21, 2018)	The Transportation and Works Department has received drawings and reports in support of the above noted application and the owner has been requested to provide additional technical details and revisions in support of the application, as follows:
	Noise Study Upon review of the latest drawings the Noise Report is to be updated to provide analysis to determine the feasibility of any required noise barrier mitigation for any amenity areas. It is also to be revised to include original AADT data and an analysis of any stationary noise emanating from existing adjacent properties.
	Traffic The Traffic Impact Study is to identify the garage entrance location in the ultimate plan to support the assumed site trip distribution and confirm with the Planning Department whether the loading space proposed on the drive aisle is acceptable. Clearance for fire route access from the Fire department is required.
	Environmental The Phase I ESA indicated the presence of an aboveground storage tank (AST) on the property. Additional information is required to confirm how potential environmental constraints identified in the report will be managed.
	All the above aspects are to be addressed prior to the Recommendation Meeting.
City Transportation and Works Department - Transit (August 23, 2018)	There is an existing transit stop located along Dundas Street at Fifth Line. The function of this bus stop is to be maintained and will remain in its current location. Convenient and accessible pedestrian linkages are to be provided between the site, the existing sidewalk network, and MiWay Transit service.
Other City Departments and External Agencies	The following City Departments and external agencies offered no objection to these applications provided that all technical matters are addressed in a satisfactory manner: Canada Post Enbridge Rogers Cable Enersource Hydro
	The following City Departments and external agencies were circulated the applications but provided no comments: Alectra Utilities Bell Trillium Health

Based on the comments received and the applicable Mississauga Official Plan policies, the following matters will have to be addressed:

- Are the policies and principles of Mississauga Official Plan maintained by this project?
- Is the proposal compatible with the character of the area given the project's land use, massing, density, setbacks and building configuration?
- Are the proposed zoning by-law exception standards appropriate?
- What are the expected parking and traffic impacts?

Development Requirements

There are engineering matters including: grading, engineering, servicing and stormwater management that will require the applicant to enter into agreements with the City. Prior to any development proceeding on-site, the City will require the submission and review of an application for site plan approval.

Other Information

The applicant has submitted the following information in support of the applications:

- Survey
- Context Map
- Concept Plan
- Site Plan
- Elevations
- Phasing Plan for Phase 2 Demolition and Construction
- Green Site and Building Initiatives
- Sun/Shadow Study
- Landscape Plans and Details
- Tree Preservation and Inventory Plan
- Engineering Plans

- Planning Justification Report
- Phase 1 Environmental Site Assessment
- Acoustical Feasibility Study
- Traffic Impact Study
- Turning Movement Diagrams
- Parking Justification
- Arborists Report
- Stormwater Management Report Brief
- Functional Servicing Report
- Draft Official Plan Amendment
- Draft Zoning By-law
- Draft R-Plan