Appendix 1, Page 1 File: OZ/OPA 21-14 W11 Date: 2023/05/19

Detailed Information and Preliminary Planning Analysis

Owner: City Park Homes (Streetsville) Inc.

6, 10 and 12 Queen Street South, 16 James Street, and 2 William Street

Table of Contents

1.	Proposed Development	2
	Site Description	
	Site Context	
4.	Summary of Applicable Policies, Regulations and Proposed Amendments	13
5.	School Accommodation	30
6.	Community Questions and Comments	31
7.	Development Issues	32
8.	Community Benefits Charge	37
9.	Next Steps	37

Appendix 1, Page 2 File: OZ/OPA 21-14 W11

Date: 2023/05/19

1. Proposed Development

The applicant has made a significant change to the development concept and is now proposing to develop the property with an eight storey apartment building with live/work units fronting Queen Street South. Official plan amendment and rezoning applications are required to permit the proposed development (refer to Section 4 for details concerning the proposed amendments).

Development Proposal		
Applications submitted:	Received: October 18, 2021 Deemed complete: November 26, 2021	
Developer/ Owner:	City Park Homes (Streetsville) Inc.	
Applicant:	Glenn Schnarr & Associates c/o Jim Levac	
Number of units:	232 units	
Unit breakdown:	Live/Work: 8 Bachelor: 19 1 Bedroom: 48 1 Bedroom + Den: 30 2 Bedroom: 111 2 Bedroom + Den: 10 3 Bedroom: 6	
Proposed Gross Floor Area:	16,668.8 m ² (179,421.6 ft ²)	
Height:	eight storeys (including mechanical penthouse / 25.6 m (83.98 ft.)	
Floor Space Index:	2.1	
Net Density:	297 units/ha 120 units/ac.	
Anticipated Population:	508* *Average household sizes for all units	

Development Proposal				
	(by type) based on the	ne 2016 Census		
Parking:	Required	Provided		
resident spaces	209	186		
visitor spaces	46	46		
Total	255	232		

Supporting Studies and Plans

The applicant has submitted the following information in support of the applications which can be viewed at:

http://www.mississauga.ca/portal/residents/development-applications:

- Planning Justification Report
- Draft Official Plan Amendment and Zoning By-law Amendment
- Housing Report
- Architectural Drawings including Concept Plan/Site Plan, Floor Plans, Building Elevations and 3D Massing Model
- Concept Plan for future development of adjacent lands.
- Topographic Survey Plan
- Grading and Servicing Plans
- Erosion and Sediment Control Plan
- Existing Storm Drainage System Plan
- Functional Servicing and Stormwater Management Report with Drainage Proposal
- Utility Plan
- Tree Inventory/Tree Preservation Plan

Appendix 1, Page 3 File: OZ/OPA 21-14 W11

Date: 2023/05/19

- Arborist Report
- Conceptual Landscape Plans
- Streetscape Feasibility Study
- Urban Design Brief
- Sun/Shadow Study
- List of Low Impact Design/Green Design Features
- Transportation Impact Study with Parking Study, Operations and Safety Assessment and Transportation Demand Management
- Waste Management Plan
- Preliminary Environmental Noise and Vibration Report
- Phase 1 & 2 Environmental Site Assessments

Application Status

Upon deeming the applications complete, the supporting studies and plans were circulated to City departments and external agencies for review and comment. These comments are summarized in Section 7 of this appendix and are to be addressed in future resubmissions of the applications.

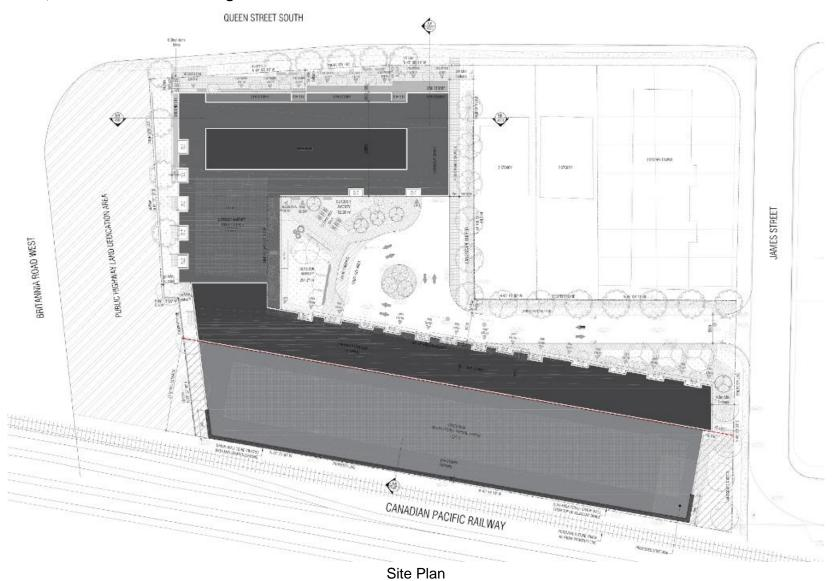
Following receipt of staff comments and the statutory public meeting held April 19, 2022 on the original development concept, the applicant revised the proposal to an eight storey apartment building with live/work units fronting Queen Street South.

A virtual pre-application community meeting was held by Ward 11 Councillor, George Carlson, on November 2, 2021 on the original concept. A statutory public meeting was then held on April 19, 2022. Refer to Section 6 of this appendix for a summary of comments received at the community meeting and from written submissions received about the applications. Refer to Appendix 3 for a copy of the Information Report associated with the April 19, 2022 public meeting.

Appendix 1, Page 4 File: OZ/OPA 21-14 W11

Date: 2023/05/19

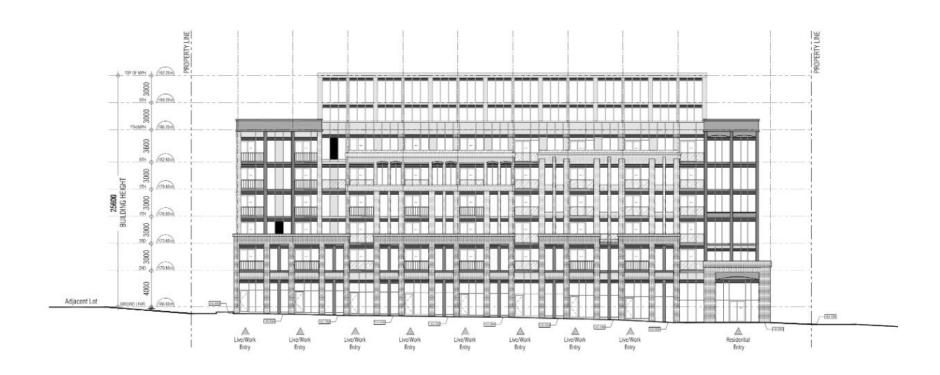
Site Plan, Elevations and Renderings



Appendix 1, Page 5 File: OZ/OPA 21-14 W11

Date: 2023/05/19

Elevations



Queen Street Elevation

Appendix 1, Page 6 File: OZ/OPA 21-14 W11 Date: 2023/05/19

Rendering



Applicant's Rendering

Appendix 1, Page 7 File: OZ/OPA 21-14 W11 Date: 2023/05/19



Applicant's Rendering

Appendix 1, Page 8 File: OZ/OPA 21-14 W11

Date: 2023/05/19

2. Site Description

Site Information

The subject lands consist of five separate properties located at the southwest corner of Queen Street South and Britannia Road West within the Streetsville Community Node Character Area. The subject lands are surrounded by a mix of residential and commercial land uses which are reflective of the historic, mixed use character of the area. The site is currently occupied by three detached homes, one of which was used for medical office purposes, a commercial building formerly used as a vehicle service garage and school bus depot.



Aerial Photo of 6, 10, 12 Queen Street South, 16 James Street and 2 William Street

Property Size and Use			
Frontages: 49.5 m (162.5 ft.) on Queen Street Sou			
33.9 m (111.2 ft.) on James Street			
Depth: Varies throughout the site due to the irregular shape of the lot			
Gross Lot Area: 0.8 ha (1.9 ac.)			
Existing Uses: Three detached homes and a communication building			



Image of existing conditions fronting James Street

Appendix 1, Page 9 File: OZ/OPA 21-14 W11

Date: 2023/05/19



Images of existing conditions fronting Queen Street South (south half of the site)



Images of existing conditions fronting Queen Street South (north half of the site)

Site History

 May 2, 2000 – SPM 99/241 W11 was approved to allow the conversion of the existing detached home at 6 Queen Street South to a medical office building.

- January 22, 2002 City Council passed By-law 0557-2001 to authorize the closure of an untraveled and unconstructed portion of William Street.
- November 1, 2006 City Council enacted OPA 49 to Mississauga Plan, a City-initiated Official Plan Amendment that redesignated the lands from Business Employment to Residential Medium Density II, and from Residential Low Density I to Main Street Commercial Special Site 9.
- June 20, 2007 Zoning By-law 0225-2007 came into force.
 The subject lands were zoned **D** (Development) and **C4-38** (Main Street Commercial Exception).
- September 9, 2011 SP 11/147 W11 is filed to allow a two storey office building containing a medical office and retail units at 6, 10 and 12 Queen Street South.
- November 12, 2012 Mississauga Official Plan came into force, which redesignated the subject lands to Residential Medium Density and Mixed Use within the Streetsville Community Node Character Area
- August 19, 2020 SP 11/147 W11 is withdrawn and cancelled.
- May 31, 2021 The applicant acquires a portion of William Street which was closed by the City on January 22, 2002.

Appendix 1, Page 10 File: OZ/OPA 21-14 W11

Date: 2023/05/19

3. Site Context

Surrounding Land Uses

The property is bordered by Britannia Road West to the north, Queen Street South to the east, James Street to the south and the CP railway corridor to the west. The lands north of Britannia Road and fronting Queen Street North consist of a variety of commercial uses including a used car dealership, a denture clinic, an auto parts store and a restaurant. South of the property, there are two detached homes. Further south, there are townhomes on the north and south side of James Street and an automotive repair facility. Properties fronting the east side of Queen Street South are occupied by detached homes currently used for office and personal service purposes. Further east, is an established low density residential neighbourhood. Beyond the railway corridor to the west, there is a low density residential neighbourhood and Dolphin Senior Public School.

The surrounding land uses are:

North: Neighbourhood and General Commercial

East: Mainstreet Commercial and low density residential South: Low and medium density residential and retail and

service commercial facilities

West: CP railway, low density residential, Dolphin Sr. Public

School

Neighbourhood Context

The subject property is located at the northern perimeter of the Streetsville Community Node, which is an area that evolved over centuries and became the Town of Streetsville in 1962. In 1974, the Town was amalgamated into the newly created City of Mississauga.

Queen Street South and Britannia Road West are identified as Corridors in the Mississauga Official Plan (MOP). The Queen Street South Corridor contains a variety of detached homes, some of which have now been converted to commercial uses including office, retail and personal service uses. The Britannia Road West Corridor functions as an arterial road servicing major and minor collector roads east and west of the Streetsville Community Node. The Community Node developed on a modified grid network of streets and contains a variety of commercial and residential building types including storefront commercial structures, purpose built commercial structures. detached homes, townhomes and older rental apartment buildings, over a number of decades dating back to the early 1950's. In recent years, there has been more residential infill development on underutilized parcels of land. South of the subject lands, the intersection of Main Street and Queen Street South, functions as the anchor of the Community Node and features a variety of storefront retail uses, restaurants and a community square which hosts a variety of community events throughout the year.

Appendix 1, Page 11 File: OZ/OPA 21-14 W11

Date: 2023/05/19



Aerial Photo of 6, 10 and 12 Queen Street South, 16 James Street, and 2 William Street

Appendix 1, Page 12 File: OZ/OPA 21-14 W11

Date: 2023/05/19

Demographics

Based on the 2016 census, the existing population of the Streetsville Community Node is 1,265 with a median age of 47 (compared to the City's median age of 40). 64% of the Community Node population is of working age (15 to 64 years of age), with 11% children (0-14 years) and 24% seniors (65 years and over). By 2031 and 2041, the population for this area is forecasted to be 2,100 and 2,800 respectively*. The average household size is 2 persons with 54% of people living in apartment buildings that are five storeys or more. The mix of housing tenure in the Community Node is 160 units (23%) owned, and 550 (77%) rented. In addition, the number of jobs within the Streetsville Community Node is 1,653. Total employment combined with the population results in a PPJ (persons plus jobs per hectare) of 54 (22 persons plus jobs per acre).

*Mississauga's growth forecasts provides population, employment and housing forecasts for the period 2021 to 2051. These growth forecasts have been endorsed by Mississauga's Council for infrastructure and land use planning purposes. These forecasts will undergo formal approvals as part of Peel's Municipal Comprehensive Review towards the middle of 2022.

Other Development Applications

The following development applications are in process or recently approved in the immediate vicinity of the subject property:

- SP21-80 W11 31 Queen Street South application in process for new, three storey, mixed use building.
- SP20-114 W11 66 Queen Street South application approved for a three storey residential apartment building in January 2022.
- SP07/208 W11 53 Queen Street South application approved a mixed use building in August 2020.
- SP21-75 W11 6005-6115 Erin Mills Parkway application approved three new industrial buildings including 1, five storey, self-storage facility.

These applications are within the anticipated population forecasted for the node.

Community and Transportation Services

This area is well served by major City of Mississauga facilities such as the Streetsville Library and Frank Dowling Park. At a larger distance, Streetsville Memorial Park and the Vic Johnson Community Centre add additional recreational options within the Streetsville Community Node.

The site is 1.5 km (0.9 mi.) from Streetsville GO Station, which provides commuter rail service Monday through Friday, to Union Station in the morning, and to Milton GO Station in the evening. Streetsville GO Station is also served by all day, two way bus service.

Appendix 1, Page 13 File: OZ/OPA 21-14 W11

Date: 2023/05/19

The following major MiWay bus routes currently service the site:

- Route 10 Bristol-Britannia
- Route 39 Britannia
- Route 43 Matheson-Argentia
- Route 44 Mississauga Road
- Route 87- Meadowvale-Skymark

The site is also serviced by a multi-use trail on Britannia Road West.

4. Summary of Applicable Policies, Regulations and Proposed Amendments

The *Planning Act* requires that Mississauga Official Plan be consistent with the Provincial Policy Statement and conform with the applicable provincial plans and Regional Official Plan. The policy and regulatory documents that affect these applications have been reviewed and summarized in the table below. Only key policies relevant to the applications have been

included. The table should be considered a general summary of the intent of the policies and should not be considered exhaustive. In the sub-section that follows, the relevant policies of Mississauga Official Plan are summarized. The development application will be evaluated based on these policies in the subsequent recommendation report.

		Key Policies	
Provincial Policy Statement (PPS) The fundamental principles set out in the PPS apply throughout Ontario. (PPS Part IV)		Settlement areas shall be the focus of growth and development. (PPS 1.1.3.1)	
	Decisions of the council of a municipality shall be consistent with PPS. (PPS 4.1)	Land use patterns within settlement areas will achieve densities and a mix of uses that efficiently use land, resources, infrastructure, public service facilities and transit. (PPS 1.1.3.2.a)	
	The Official Plan is the most important vehicle for implementation of the Provincial Policy Statement (PPS 4.6)	Planning authorities shall identify appropriate locations and promote opportunities for intensification and redevelopment. (PPS 1.1.3.3)	

Appendix 1, Page 14 File: OZ/OPA 21-14 W11 Date: 2023/05/19

Policy Document	Legislative Authority/Applicability	Key Policies
	On April 6, 2023 the Ministry of Municipal Affairs and Housing released the new Provincial Planning Statement for comment. The Provincial Planning Statement will replace both the Provincial Policy Statement and Growth Plan for the Greater Golden Horseshoe. At the time of writing this report, the new Provincial Planning Statement is not in force and effect.	Planning authorities shall provide for an appropriate range and mix of housing types and densities to meet projected needs of current and future residents of the regional market area. (PPS 1.4.3) Major facilities and sensitive land uses shall be planned and developed to avoid, or if avoidance is not possible, minimise and mitigate risk to public health and safety, and to ensure the long-term operational and economic viability of major facilities in accordance with provincial guidelines, standards and procedures. (PPS 1.2.6.1) Planning for land uses in the vicinity of airports, rail facilities and marine facilities shall be undertaken so that their long-term operation and economic role is protected; and that airports, rail facilities and marine facilities and uses are appropriately designed, buffered and/or separated from
Growth Plan for the Greater Golden Horseshoe (Growth Plan)	The Growth Plan applies to the area designated as the Greater Golden Horseshoe growth plan area. All decisions made on or after May 16, 2019 in respect of the exercise of any authority that affects a planning matter will conform with this Plan, subject to any legislative or regulatory provisions providing otherwise. (Growth Plan 1.2.2)	each other, in accordance with policy 1.2.6 (PPS 1.6.9.1) Within settlement areas, growth will be focused in delineated built-up areas; strategic growth areas; locations with existing or planned transit; and, areas with existing or planned public service facilities. (Growth Plan 2.2.1.2 c) Complete communities will feature a diverse mix of land uses; improve social equity and quality of life; provide a range and mix of housing options; provide convenient access to a range of transportation options, public service facilities, open spaces and parks, and healthy, local and affordable food options; provide a more compact built form; mitigate and adapt to climate change impacts; and, integrate green infrastructure. (Growth Plan 2.2.1.4) To achieve minimum intensification and density targets, municipalities will develop and implement urban design and site design official plan policies and other supporting documents that direct the development of high quality public realm and compact built form. (Growth Plan 5.2.5.6)
Region of Peel Official Plan (ROP)	These applications were submitted prior to the Region of Peel's new Official Plan coming into effect on November 4, 2022. The previous ROP, which was approved by the Ministry of Municipal Affairs and Housing on October 22, 1996, will be used to evaluate the proposal. The Region of Peel approved MOP on September 22, 2011, which is the primary instrument used to evaluate development applications. The proposed development applications were circulated to the Region who has advised that in its current state,	The ROP identifies the subject lands as being located within Peel's Urban System. General objectives of ROP, as outlined in Section 5.3, include conserving the environment, achieving sustainable development, establishing healthy complete communities, achieving intensified and compact form and mix of land uses in appropriate areas that efficiently use land, services, infrastructure and public finances, while taking into account the characteristics of existing communities and services, and achieving an urban form and densities that are pedestrian-friendly and transit supportive.

Appendix 1, Page 15 File: OZ/OPA 21-14 W11

Date: 2023/05/19

Policy Document Legislative Authority/Applicability		Key Policies
Tonoy Booumon	the application meets the requirements for exemption from Regional approval. Local official plan amendments are generally exempt from approval where they have had regard for the <i>Provincial Policy Statement</i> and applicable Provincial Plans, where the City Clerk has certified that processing was completed in accordance with the <i>Planning Act</i> and where the Region has advised that no Regional official plan amendment is required to accommodate the local official plan amendment. The Region provided additional comments which are discussed in Section 8 of this Appendix	In addition: Support a safe and efficient railway network by ensuring that noise, vibration and safety issues are addressed for development adjacent to railway corridors and terminal facilities (ROP 5.9.7.2.5)

Mississauga Official Plan

The policies of Mississauga Official Plan (MOP) implement provincial directions for growth. MOP is generally consistent with the PPS and conforms with the Growth Plan, Greenbelt Plan, PBWP and ROP. The City's MOP review is currently underway to ensure consistency with and conformity to changes in legislation and planning policy documents, including recent changes to the Planning Act, the 2020 PPS, the Growth Plan 2019 and Amendment No.1 (2020), and the Region of Peel's new Official Plan.

Existing Designation

The lands are located within the Streetsville Community Node Character Area and are designated **Mixed Use** and **Residential Medium Density**. The **Mixed Use** designation permits residential uses in conjunction with other permitted uses such as financial institutions, personal service establishments,

restaurants, retail stores and secondary offices. Residential uses at grade, as proposed by the applicant, are not permitted in the **Mixed Use** designation. The **Residential Medium Density** designation permits all forms of townhouses. The western half of the subject lands adjacent to the railway are subject to FSI (Floor Space Index) ranges of 0.3 – 1. The eastern half of the subject lands which front Queen Street are located in Special Site 5 of the Streetsville Community Node Character Area. Special Site 5 establishes a prohibition on drive-through facilities within **Mixed Use** designations.

The subject property is not located within a Major Transit Station Area (MTSA).

Appendix 1, Page 16 File: OZ/OPA 21-14 W11

Date: 2023/05/19

Proposed Designation

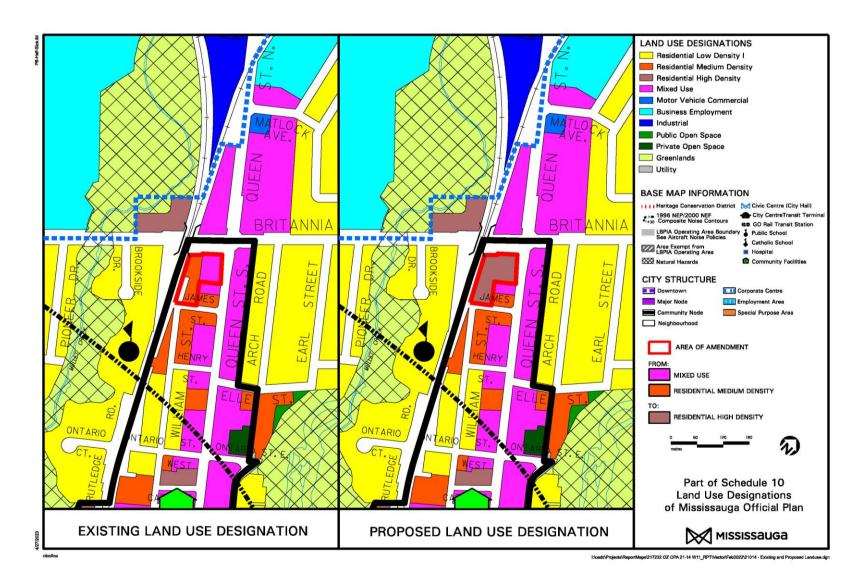
The applicant is proposing to change the designation to **Residential High Density** to permit an eight storey apartment building with live/work units fronting Queen Street South. The applicant will need to demonstrate consistency with the intent of MOP and shall have regards for the appropriateness of the

proposed built form in terms of compatibility with the surrounding context and character of the area.

Through the processing of the applications, staff may recommend a more appropriate designation to reflect the proposed development in the Recommendation Report.

Appendix 1, Page 17 File: OZ/OPA 21-14 W11

Date: 2023/05/19



Excerpt of Streetsville Community Node Character Area

Appendix 1, Page 18 File: OZ/OPA 21-14 W11

Date: 2023/05/19

Relevant Mississauga Official Plan Policies

The following policies are applicable in the review of these applications. In some cases the description of the general intent summarizes multiple policies.

	General Intent
Chapter 5 Direct Growth	Most of Mississauga's future growth will be directed to Intensification Areas (Section 5.1.4)
	Mississauga encourages compact, mixed use development that is transit supportive, in appropriate locations, to provide a range of local live/work opportunities. (Section 5.1.6)
	Community Nodes are intensification areas (Section 5.3.3.3)
	Redevelopment of Mixed Use sites in Community Nodes that result in a loss of commercial floor space will not be permitted unless it can be demonstrated that the planned function of the commercial component will be maintained after redevelopment (Section 5.3.3.8)
	Development in Community Nodes will be in a form and density that complements the existing character of historical Nodes or that achieves a high quality urban environment within more recently developed Nodes. (Section 5.3.3.11)
	Development on Corridors should be compact, mixed use and transit friendly and appropriate to the context of the surrounding Neighbourhood. (Section 5.4.4)
Chapter 6 Value The Environment	The sound levels anticipated on the site of a proposed development will be established on the basis of the predictable worst case noise impact from the stationary source(s) in accordance with the applicable Provincial Government environmental noise guideline. (Section 6.10.1.3)
	Development that includes outdoor passive recreation areas will generally not be permitted in locations where the mitigated outdoor noise levels are forecast to exceed the limits specified by the applicable Provincial Government environmental noise guideline.(Section 6.10.1.4)
	Development with a residential component such as dwellings, or any development that includes bedrooms, sleeping quarters or reading rooms and other noise sensitive uses that will be subject to high levels of noise from a stationary noise source, will only be permitted if noise mitigation measures are implemented at the source of the noise or if the development contains mitigative measures which will result in noise levels that comply with the limits specified by the applicable Provincial Government environmental noise guideline. (Section 6.10.1.5)
	The use of the Class 4 area classification, as specified in the applicable Provincial Government environmental noise guideline, is at the City's discretion. The introduction of a Class 4 area will require Council approval. a. The use of Class 4 will only be considered where it can be demonstrated that: • the development proposal is for a new noise sensitive land use in proximity to an existing, lawfully established stationary noise source; • the development proposal for a new noise sensitive use does not impair the long term viability and operation of an

Appendix 1, Page 19 File: OZ/OPA 21-14 W11

Date: 2023/05/19

General Intent

employment use;

- it is in the strategic interest of the City, furthers the objectives of Mississauga Official Plan and supports community building goals; and
- all possible measures of noise attenuation have been assessed for both the proposed development site and the stationary noise source, including, but not limited to, building design and siting options for the proposed new noise sensitive use;
- b. Notwithstanding the above conditions, the use of Class 4 will receive more favourable consideration if the stationary noise source is a temporary situation and it is expected that the stationary noise source will be removed through future redevelopment; and
- c. Mississauga will require that prospective purchasers be notified that the building is located in a Class 4 area and informed of any agreements as may be required for noise mitigation. A noise warning clause shall be included in agreements that are registered on title, including condominium disclosure statements and declarations. Section 6.10.1.6)

Where residential and other land uses sensitive to noise are proposed in close proximity to rail lines, it may be necessary to mitigate noise impact, in part by way of the building and site design. Residential development or any development that includes outdoor living areas will generally not be permitted in locations where the mitigated outdoor noise levels are forecast to exceed the limits specified by the applicable Provincial Government environmental noise guideline. A feasibility and/or detailed noise impact study will be required to demonstrate that every effort has been made to achieve the sound level limits specified by the applicable Provincial Government environmental noise guideline, for an outdoor living area (55 dBA or less). Only in cases where the required noise attenuation measures are not feasible for technical, economic, aesthetic or administrative reasons would excess noise above the limit (55 dBA) be acceptable, with a warning clause to prospective purchasers, consistent with the applicable Provincial Government environmental noise guideline. In these situations, any excess noise above the limit will not be acceptable if it exceeds 60 dBA. (Section 6.10.4.1)

Development with a residential component such as dwellings, or any development which includes bedrooms, sleeping quarters, living rooms, reading rooms and other noise sensitive uses which will be subject to high levels of railroad noise, will only be permitted if it includes structural features that result in interior noise levels that comply with the indoor standards specified by the applicable Provincial Government environmental noise guideline. (Section 6.10.4.2)

Mississauga will require tenants and purchasers to be notified where the analysis indicates that anticipated sound levels in the outdoor living area would exceed the outdoor sound level limits stipulated by the applicable Provincial Government environmental noise guideline by up to five dBA. Notice will also be required when rail noise necessitates central air conditioning or the provision for central air conditioning to achieve the indoor noise level limits stipulated by the applicable Provincial Government environmental noise guideline. (Section 6.10.4.4)

As a condition of approval of development applications, notice will be given by the developer to purchasers and tenants of existing and potential impacts of rail use and operations and the maintenance of the required abatement measures. (Section 6.10.4.5)

Appendix 1, Page 20 File: OZ/OPA 21-14 W11 Date: 2023/05/19

setback as necessary to meet industry best practices and the requirements of the applicable rail company, to the satisfaction of the which takes into account safety barriers (e.g. berms, walls), topography, intervening structures and the surrounding pattern of development. (Section 6.10.4.7) Through development applications, the incorporation of security fencing to prevent trespassing on the railway right-of-way may be required. (Section 6.10.4.7) Mississauga will ensure that the housing mix can accommodate people with diverse housing preferences and socioeconomic characteristics and needs. (Section 7.1.6) Mississauga will ensure that housing is provided in a manner that maximizes the use of community infrastructure and engineering services, while meeting the housing needs and preferences of Mississauga residents. (Section 7.2.1) Mississauga will provide opportunities for: a. the development of a range of housing choices in terms of type, tenure and price; b. the production of a variety of affordable dwelling types for both the ownership and rental markets; and c. the production of housing for those with special needs, such as housing for the elderly and shelters. (Section 7.2.2) When making planning decisions, Mississauga will ensure that housing is provided in a manner that fully implements the intent of Provincial and Regional housing policies. (Section 7.2.3) Applications for development involving cultural heritage resources will be required to include a Heritage Impact Assessment prep the satisfaction of the City and other appropriate authorities having jurisdiction. (Section 7.4.1.10) Mississauga will develop an urban form based on the urban system and the hierarchy identified in the city structure as shown on Schedule 1: Urban System. (Section 9.1.1) Development on Corridors will be consistent with existing or planned character, seek opportunities to enhance the Corridor and papropriate transitions to neighbouring uses. (Section 9.1.5) Mississauga will encourage a high quality, compact and urb	G	General Intent
required. (Section 6.10.4.7) Chapter 7 Complete Communities Mississauga will ensure that the housing mix can accommodate people with diverse housing preferences and socioeconomic characteristics and needs. (Section 7.1.6) Mississauga will ensure that housing is provided in a manner that maximizes the use of community infrastructure and engineering services, while meeting the housing needs and preferences of Mississauga residents. (Section 7.2.1) Mississauga will provide opportunities for: a. the development of a range of housing choices in terms of type, tenure and price; b. the production of a variety of affordable dwelling types for both the ownership and rental markets; and c. the production of housing for those with special needs, such as housing for the elderly and shelters. (Section 7.2.2) When making planning decisions, Mississauga will ensure that housing is provided in a manner that fully implements the intent of Provincial and Regional housing policies. (Section 7.2.3) Applications for development involving cultural heritage resources will be required to include a Heritage Impact Assessment prep the satisfaction of the City and other appropriate authorities having jurisdiction. (Section 7.4.1.10) Chapter 9 Build A Desirable Urban Form Mississauga will develop an urban form based on the urban system and the hierarchy identified in the city structure as shown on Schedule 1: Urban System. (Section 9.1.1) Development on Corridors will be consistent with existing or planned character, seek opportunities to enhance the Corridor and pappropriate transitions to neighbouring uses. (Section 9.1.5) Mississauga will encourage a high quality, compact and urban built for to reduce the impact of extensive parking areas, enhance pedestrian circulation, complement adjacent uses, and distinguish the significance of the Intensification Areas from surrounding a (Section 9.2.1.4) Small land parcels should be assembled to create efficient development parcels (Section 9.2.1.5) Mississauga will encourage the co	SE W	
characteristics and needs. (Section 7.1.6) Mississauga will ensure that housing is provided in a manner that maximizes the use of community infrastructure and engineering services, while meeting the housing needs and preferences of Mississauga residents. (Section 7.2.1) Mississauga will provide opportunities for: a. the development of a range of housing choices in terms of type, tenure and price; b. the production of a variety of affordable dwelling types for both the ownership and rental markets; and c. the production of housing for those with special needs, such as housing for the elderly and shelters. (Section 7.2.2) When making planning decisions, Mississauga will ensure that housing is provided in a manner that fully implements the intent of Provincial and Regional housing policies. (Section 7.2.3) Applications for development involving cultural heritage resources will be required to include a Heritage Impact Assessment prep the satisfaction of the City and other appropriate authorities having jurisdiction. (Section 7.4.1.10) Chapter 9 Build A Desirable Urban Form Mississauga will develop an urban form based on the urban system and the hierarchy identified in the city structure as shown on Schedule 1: Urban System. (Section 9.1.1) Development on Corridors will be consistent with existing or planned character, seek opportunities to enhance the Corridor and pappropriate transitions to neighbouring uses. (Section 9.1.5) Mississauga will encourage a high quality, compact and urban built for to reduce the impact of extensive parking areas, enhance pedestrian circulation, complement adjacent uses, and distinguish the significance of the Intensification Areas from surrounding a (Section 9.2.1.4) Small land parcels should be assembled to create efficient development parcels (Section 9.2.1.5) Mississauga will encourage the consolidation of access points and shared parking, service areas and driveway entrances (Section 9.2.1.5)		
Mississauga will ensure that housing is provided in a manner that maximizes the use of community infrastructure and engineering services, while meeting the housing needs and preferences of Mississauga residents. (Section 7.2.1) Mississauga will provide opportunities for: a. the development of a range of housing choices in terms of type, tenure and price; b. the production of a variety of affordable dwelling types for both the ownership and rental markets; and c. the production of housing for those with special needs, such as housing for the elderly and shelters. (Section 7.2.2) When making planning decisions, Mississauga will ensure that housing is provided in a manner that fully implements the intent of Provincial and Regional housing policies. (Section 7.2.3) Applications for development involving cultural heritage resources will be required to include a Heritage Impact Assessment prep the satisfaction of the City and other appropriate authorities having jurisdiction. (Section 7.4.1.10) Chapter 9 Build A Desirable Urban Form Mississauga will develop an urban form based on the urban system and the hierarchy identified in the city structure as shown on Schedule 1: Urban System. (Section 9.1.1) Development on Corridors will be consistent with existing or planned character, seek opportunities to enhance the Corridor and p appropriate transitions to neighbouring uses. (Section 9.1.5) Mississauga will encourage a high quality, compact and urban built for to reduce the impact of extensive parking areas, enhance pedestrian circulation, complement adjacent uses, and distinguish the significance of the Intensification Areas from surrounding a (Section 9.2.1.4) Small land parcels should be assembled to create efficient development parcels (Section 9.2.1.5) Mississauga will encourage the consolidation of access points and shared parking, service areas and driveway entrances (Section 9.2.1.5)	plete ch	
a. the development of a range of housing choices in terms of type, tenure and price; b. the production of a variety of affordable dwelling types for both the ownership and rental markets; and c. the production of housing for those with special needs, such as housing for the elderly and shelters. (Section 7.2.2) When making planning decisions, Mississauga will ensure that housing is provided in a manner that fully implements the intent of Provincial and Regional housing policies. (Section 7.2.3) Applications for development involving cultural heritage resources will be required to include a Heritage Impact Assessment prep the satisfaction of the City and other appropriate authorities having jurisdiction. (Section 7.4.1.10) Chapter 9 Build A Desirable Urban Form Mississauga will develop an urban form based on the urban system and the hierarchy identified in the city structure as shown on Schedule 1: Urban System. (Section 9.1.1) Development on Corridors will be consistent with existing or planned character, seek opportunities to enhance the Corridor and p appropriate transitions to neighbouring uses. (Section 9.1.5) Mississauga will encourage a high quality, compact and urban built for to reduce the impact of extensive parking areas, enhance pedestrian circulation, complement adjacent uses, and distinguish the significance of the Intensification Areas from surrounding a (Section 9.2.1.4) Small land parcels should be assembled to create efficient development parcels (Section 9.2.1.5) Mississauga will encourage the consolidation of access points and shared parking, service areas and driveway entrances (Section 9.2.1.5)	M	
Provincial and Regional housing policies. (Section 7.2.3) Applications for development involving cultural heritage resources will be required to include a Heritage Impact Assessment prep the satisfaction of the City and other appropriate authorities having jurisdiction. (Section 7.4.1.10) Chapter 9 Build A Desirable Urban Form Mississauga will develop an urban form based on the urban system and the hierarchy identified in the city structure as shown on Schedule 1: Urban System. (Section 9.1.1) Development on Corridors will be consistent with existing or planned character, seek opportunities to enhance the Corridor and p appropriate transitions to neighbouring uses. (Section 9.1.5) Mississauga will encourage a high quality, compact and urban built for to reduce the impact of extensive parking areas, enhance pedestrian circulation, complement adjacent uses, and distinguish the significance of the Intensification Areas from surrounding a (Section 9.2.1.4) Small land parcels should be assembled to create efficient development parcels (Section 9.2.1.5) Mississauga will encourage the consolidation of access points and shared parking, service areas and driveway entrances (Section 9.2.1.5)	М	a. the development of a range of housing choices in terms of type, tenure and price;b. the production of a variety of affordable dwelling types for both the ownership and rental markets; and
the satisfaction of the City and other appropriate authorities having jurisdiction. (Section 7.4.1.10) Chapter 9 Build A Desirable Urban Form Mississauga will develop an urban form based on the urban system and the hierarchy identified in the city structure as shown on Schedule 1: Urban System. (Section 9.1.1) Development on Corridors will be consistent with existing or planned character, seek opportunities to enhance the Corridor and p appropriate transitions to neighbouring uses. (Section 9.1.5) Mississauga will encourage a high quality, compact and urban built for to reduce the impact of extensive parking areas, enhance pedestrian circulation, complement adjacent uses, and distinguish the significance of the Intensification Areas from surrounding a (Section 9.2.1.4) Small land parcels should be assembled to create efficient development parcels (Section 9.2.1.5) Mississauga will encourage the consolidation of access points and shared parking, service areas and driveway entrances (Section 9.2.1.5)		When making planning decisions, Mississauga will ensure that housing is provided in a manner that fully implements the intent of the Provincial and Regional housing policies. (Section 7.2.3)
Build A Desirable Urban Form Schedule 1: Urban System. (Section 9.1.1) Development on Corridors will be consistent with existing or planned character, seek opportunities to enhance the Corridor and paperopriate transitions to neighbouring uses. (Section 9.1.5) Mississauga will encourage a high quality, compact and urban built for to reduce the impact of extensive parking areas, enhance pedestrian circulation, complement adjacent uses, and distinguish the significance of the Intensification Areas from surrounding a (Section 9.2.1.4) Small land parcels should be assembled to create efficient development parcels (Section 9.2.1.5) Mississauga will encourage the consolidation of access points and shared parking, service areas and driveway entrances (Section 9.2.1.5)		Applications for development involving cultural heritage resources will be required to include a Heritage Impact Assessment prepared to he satisfaction of the City and other appropriate authorities having jurisdiction. (Section 7.4.1.10)
Development on Corridors will be consistent with existing or planned character, seek opportunities to enhance the Corridor and paper appropriate transitions to neighbouring uses. (Section 9.1.5) Mississauga will encourage a high quality, compact and urban built for to reduce the impact of extensive parking areas, enhance pedestrian circulation, complement adjacent uses, and distinguish the significance of the Intensification Areas from surrounding a (Section 9.2.1.4) Small land parcels should be assembled to create efficient development parcels (Section 9.2.1.5) Mississauga will encourage the consolidation of access points and shared parking, service areas and driveway entrances (Section 9.2.1.5)	d A Desirable So	
pedestrian circulation, complement adjacent uses, and distinguish the significance of the Intensification Areas from surrounding a (Section 9.2.1.4) Small land parcels should be assembled to create efficient development parcels (Section 9.2.1.5) Mississauga will encourage the consolidation of access points and shared parking, service areas and driveway entrances (Section 9.2.1.5)	D	Development on Corridors will be consistent with existing or planned character, seek opportunities to enhance the Corridor and provide appropriate transitions to neighbouring uses. (Section 9.1.5)
Mississauga will encourage the consolidation of access points and shared parking, service areas and driveway entrances (Section	pe	pedestrian circulation, complement adjacent uses, and distinguish the significance of the Intensification Areas from surrounding areas.
	Si	small land parcels should be assembled to create efficient development parcels (Section 9.2.1.5)
		dississauga will encourage the consolidation of access points and shared parking, service areas and driveway entrances (Section 0.2.1.6)
Development will be designed to support and incorporate pedestrian and cycling connections. (Section 9.2.1.22)	D	Development will be designed to support and incorporate pedestrian and cycling connections. (Section 9.2.1.22)

Appendix 1, Page 21 File: OZ/OPA 21-14 W11

Date: 2023/05/19

	General Intent
	Development will create a sense of gateway to the Intensification Area with prominent built form and landscaping (Section 9.2.1.27)
	Developments should minimize the use of surface parking in favour of underground or aboveground structured parking. All surface parking should be screened from the street and be designed to ensure for natural surveillance from public areas. Aboveground structured parking should be lined with residential, commercial or office uses. (Section 9.2.1.37)
	Parking lots and structures should not be located adjacent to major streets (Section 9.2.1.38)
	An appropriate gateway treatment will be created at city boundaries, major Provincial highway interchanges and at entry points to Intensification Areas through high quality development, massing of buildings, open spaces, landscaping and streetscape. (Section 9.3.3.1)
	Private open space and/or amenity areas will be required for all development. (Section 9.3.5.5)
	Developments will be sited and massed to contribute to a safe and comfortable environment for pedestrians by providing walkways that are connected to the public sidewalk, are well lit, attractive and safe (Section 9.5.2.2.a)
	Building façades should be articulated to include changes in materials, or material treatments, as well as the indication of transition between floors and interior spaces to provide visual interest and relief (Section 9.5.3.3.)
Chapter 11 General Land Use Designations	 Lands designated Residential High Density will permit the following use: Apartment dwelling Uses permitted in the Residential Medium Density designation, accessory to apartment dwellings on the same property
	 Uses permitted in the Convenience Commercial designation re permitted at grade in apartment dwellings, except for commercial parking facilities, gas bars, and drive through facilities. (Section 11.2.5.6)
Chapter 14 Community Nodes	For lands within a Community Node a minimum building height of two storeys to a maximum building height of four storeys will apply, unless Character Area policies specify alternative building height requirements or until such time as alternative building heights are determined through the review of Character Area policies. (Section 14.1.1.2)
	Development will be compatible with and enhance the village character of Streetsville as a distinct established community by integrating with the surrounding area. (Section 14.10.1.1)
	Development with a high level of urban design, pedestrian amenity, landscaping and compact built form will be encouraged to create a strong sense of place and reinforce the role of the Community Node as the centre of activity for the surrounding community (Section 14.10.1.2)
	Queen Street South will remain the focus of the commercial core within the Streetsville Community Node. (Section 14.10.1.3)
	The development of symbolic gateways to define entry to and exit from the Streetsville Community Node will be encouraged. (Section 14.10.1.4)
	Designs for new buildings and additions will enhance the historic character and heritage context of the Streetsville Community Node through appropriate height, massing, architectural pattern, proportions, set back and general appearance. (Section 14.10.1.6)

Appendix 1, Page 22 File: OZ/OPA 21-14 W11

Date: 2023/05/19

	General Intent
	For lands designated Residential High Density a maximum building height of seven storeys is permitted (14.10.2.2)
Chapter 19 Implementation	 This section contains criteria which requires an applicant to submit satisfactory planning reports to demonstrate the rationale for the proposed amendment as follows: the proposal would not adversely impact or destabilize the following: the overall intent, goals and objectives of the Official Plan; and the development and functioning of the remaining lands which have the same designation, or neighbouring lands; that a municipal comprehensive review of the land use designation or a five year review is not required; the lands are suitable for the proposed uses, and compatible with existing and future uses of surrounding lands; there are adequate engineering services, community infrastructure and multi-modal transportation systems to support the proposed application; a planning rationale with reference to Mississauga Official Plan policies, other relevant policies, good planning principles and the merits of the proposed amendment in comparison with the existing designation has been provided by the applicant. (Section 19.5.1)

Mississauga Zoning By-law

Existing Zoning

The western half of the subject property is currently zoned D (Development) and the eastern half of the subject property is C4-38 (Mainstreet Commercial – Exception). The D (Development) zone permits uses legally existing at the time of enactment of the Mississauga Zoning By-law. The C4-38 (Mainstreet Commercial – Exception) zone permits all uses permitted within the C4 zone in addition to the existing detached dwellings that are currently on site. The exception zone applies site specific zone regulations with respect to minimum and maximum front yard setbacks and maximum building height.

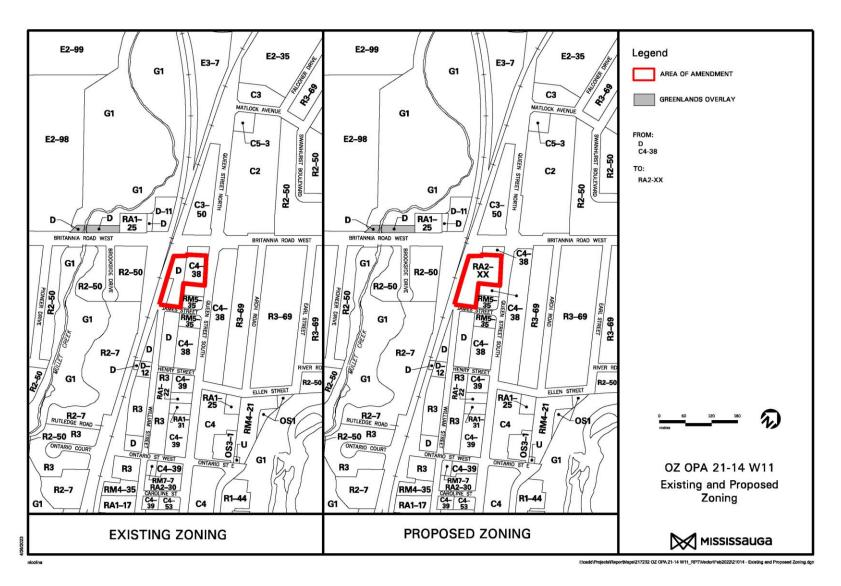
Proposed Zoning

The applicant is proposing to zone the property **RA2 - Exception** (Apartments - Exception) to permit an eight storey apartment building with live/work units fronting Queen Street South.

Through the processing of the applications staff may recommend a more appropriate zone category for the development in the Recommendation Report.

Appendix 1, Page 23 File: OZ/OPA 21-14 W11

Date: 2023/05/19



Excerpt of Zoning Map 39E

Appendix 1, Page 24 File: OZ/OPA 21-14 W11 Date: 2023/05/19

Proposed Zoning Regulations

Zone Regulations	Existing D Zone Regulations	Existing C4-38 Regulations	RA2 Base Zone Regulations	Proposed RA2 Exception Zone Regulations
Permitted Use	A building or structure legally existing on the date of passing of this By-law and the existing legal use of such building or structure.	Additional permitted uses: Detached dwelling legally existing on the date of passing of this By-law 1	Apartment Long Term Card Building Retirement Building Additional uses: Retail store Service Establishment Financial Institution Office Medical Office - Restricted	Apartment Additional uses: Day Care Education and Training Facility Financial Institution Office Service Establishment Retail Store Recreational Establishment Restaurant Take Out Restaurant Veterinary Clinic
Maximum Floor Space Index – Apartment Zone	N/A	N/A	1.0	2.13
Maximum Height	10.7 m (35.1 ft.)	2 storeys	26.0 m (85.3 ft.) and 8 storeys	27.0 m (88.6 ft.) and 8 storeys
Minimum Front Yard and Exterior Side Yards For the portion of the dwelling with a height of less than	7.5 m (24.6 ft.)	Front Yard: 4.5 m (14.8 ft.)	7.5 m (24.6 ft.)	N/A – to be regulated in accordance with a building envelope schedule 3.0 m (9.8 ft.) along

Appendix 1, Page 25 File: OZ/OPA 21-14 W11 Date: 2023/05/19

Zone Regulations	Existing D Zone Regulations	Existing C4-38 Regulations	RA2 Base Zone Regulations	Proposed RA2 Exception Zone Regulations
or equal to 13.0 m (42.65 ft.)				Queen Street frontage
For the portion of the dwelling with a height greater than 13.0 m (42.65 ft.) and less than or equal to 20.0 m (65.62 ft.)			8.5 m (27.9 ft.)	3.0 m (9.8 ft.) along Britannia Road West frontage
For the portion of the dwelling with a height greater than 20.0 m (65.62 ft.) and less than or equal to 26.0 m (85.3 ft.)			9.5 m (31.2 ft.)	
For the portion of the dwelling with a height greater than 26.0 m (85.3 ft.)			10.5 m (34.5 ft.)	
Minimum Interior Side Yard For the portion of the dwelling with a height of less than	N/A	N/A	4.5 m (14.8 ft.)	N/A – to be regulated in accordance with a building envelope schedule
or equal to 13.0 m (42.65 ft.)				

Appendix 1, Page 26 File: OZ/OPA 21-14 W11

Date: 2023/05/19

Zone Regulations	Existing D Zone Regulations	Existing C4-38 Regulations	RA2 Base Zone Regulations	Proposed RA2 Exception Zone Regulations
For the portion of the dwelling with a height greater than 13.0 m (42.65 ft.) and less than or equal to 20.0 m (65.62 ft.)			6.0 m (19.7 ft.)	
For the portion of the dwelling with a height greater than 20.0 m (65.62 ft.) and less than or equal to 26.0 m (85.3 ft.)			7.5 m (24.6 ft.)	
For the portion of the dwelling with a height greater than 26.0 m (85.3 ft.)			9.0 m (29.5 ft.)	
Minimum Rear Yard For the portion of the dwelling with a height of less than or equal to 13.0 m (42.65 ft.)	N/A	N/A	7.5 m (24.6 ft.)	N/A – to be regulated in accordance with a building envelope schedule
For the portion of the dwelling with a			10.0 m (32.8 ft.)	

Appendix 1, Page 27 File: OZ/OPA 21-14 W11

Date: 2023/05/19

Zone Regulations	Existing D Zone Regulations	Existing C4-38 Regulations	RA2 Base Zone Regulations	Proposed RA2 Exception Zone Regulations
height greater than 13.0 m (42.65 ft.) and less than or equal to 20.0 m (65.62 ft.)				
For the portion of the dwelling with a height greater than 20.0 m (65.62 ft.) and less than or equal to 26.0 m (85.3 ft.)			12.5 m (41.0 ft.)	
For the portion of the dwelling with a height greater than 26.0 m (85.3 ft.)			15.0 m (49.2 ft.)	
Minimum Parking	N/A	Varies, depending on use of	Condominium Apartment –	232 proposed
Spaces		land	Precinct 2:	parking spaces
			0.9 resident spaces per unit	0.8 resident spaces per unit
			0.2 visitor spaces per unit	-
			Day Care – 2.5 spaces per 100 m ² (1,076.4 ft ²) GFA-	0.2 visitor spaces per unit
			non- residential;	Non-residential
				parking spaces are
			Education and Training	to be shared with
			Facility – 5.0 spaces per 100	residential / visitor

Appendix 1, Page 28 File: OZ/OPA 21-14 W11 Date: 2023/05/19

Zone Regulations	Existing D Zone Regulations	Existing C4-38 Regulations	RA2 Base Zone Regulations	Proposed RA2 Exception Zone Regulations
			m² (1,076.4 ft²) GFA-non-residential ;	parking
			Financial Institution – 3.0 spaces per 100 m² (1,076.4 ft²) GFA – non-residential;	
			Office – 2.5 spaces per 100 m ² (1,076.4 ft ²) GFA – non- residential;	
			Service Establishment – 5.4 spaces per 100 m² (1,076.4 ft²) GFA – non-residential;	
			Retail Store – 3.0 spaces per 100 m ² (1,076.4 ft ²) GFA-non- residential;	
			Recreational Establishment – 4.5 spaces per 100 m ² (1,076.4 ft ²) GFA – non-residential;	
			Restaurant, less than or equal to 220 sq. m GFA – 3.0 spaces per 100 m ² (1,076.4 ft ²) GFA-non-residential ;	
			Take-Out Restaurant – 3.0 spaces per 100 m² (1,076.4 ft²) GFA-non-residential	

Appendix 1, Page 29 File: OZ/OPA 21-14 W11

Date: 2023/05/19

Zone Regulations	Existing D Zone Regulations	Existing C4-38 Regulations	RA2 Base Zone Regulations	Proposed RA2 Exception Zone Regulations
			Veterinary Clinic – 3.0 spaces per 100 m ² (1,076.4 ft ²) GFA – non-residential	
Minimum Landscaped Area	N/A	N/A	40% of the lot area	A reduced landscaped area is being requested and will be confirmed through the review of the application
Minimum Amenity Area	N/A	N/A	The greater of 5.6 m ² (60.3 ft ²). per dwelling unit or 10% of the site area	2 m ² (21.53 ft ²) per dwelling unit

Note:

- (1) The provisions listed are based on information provided by the applicant, which is subject to revisions as the application is further refined. In addition to the regulations listed, other minor and technical variations to the implementing by-law may also apply, including changes that may take place before Council adoption of the by-law, should the application be approved.
- (2) In addition to the C4-38 Exception zone additional permitted uses, the C4 Base zone also permits a range of Commercial uses such as: Retail Store, Restaurant, Take-out Restaurant, Veterinary Clinic, Animal Care Establishment, Funeral Establishment, Personal Service Establishment, Commercial School, Financial Institution, Repair Establishment, Beverage/Food Preparation Establishment, Medical Office, Office, Overnight Accommodation, Banquet Hall/Conference Centre/Convention Centre, Recreational Establishment, Entertainment Establishment, Private Club, University/College, Apartment, Dwelling Unit located above the first storey of a commercial building.

Affordable Housing

In October 2017 City Council approved *Making Room for the Middle – A Housing Strategy for Mississauga* which identified housing affordability issues for low and moderate incomes in the

city. In accordance with the Provincial Growth Plan (2019) and Amendment No. 1 (2020), *Provincial Policy Statement* (2020), Regional Official Plan and Mississauga Official Plan (MOP), the City requests that proposed multi-unit residential developments

Appendix 1, Page 30 File: OZ/OPA 21-14 W11

Date: 2023/05/19

incorporate a mix of units to accommodate a diverse range of incomes and household sizes.

Applicants proposing non-rental residential developments of 50 units or more requiring an official plan amendment or rezoning for additional height and/or density beyond as-of-right permissions will be required to demonstrate how the proposed development is consistent with/conforms to Provincial, Regional and City housing policies. The City's official plan indicates that the City will provide opportunities for the provision of a mix of housing types, tenures and at varying price points to accommodate households. The City's annual housing targets by type are contained in the Region of Peel Housing and Homelessness Plan 2018-2028

https://www.peelregion.ca/housing/housinghomelessness/pdf/plan-2018-2028.pdf.

To achieve these targets, the City is requesting that a minimum of 10% of new ownership units be affordable. The 10% contribution rate will not be applied to the first 50 units of a development. The contribution may be in the form of on-site or off-site units, land dedication, or financial contributions to affordable housing elsewhere in the city. The provision of affordable housing through these applications is currently under review.

5. School Accommodation

The Peel District School Board

Student Yield	School Accommodation		
25 Kindergarten to Grade 5	Ray Underhill Public School	Dolphin Senior Public School	Streetsville Secondary School
8 Grade 6 to Grade 8	Enrolment: 307	Enrolment: 555	Enrolment: 1,008
5 Grade 9 to Grade 12	Capacity: 378	Capacity: 483	Capacity: 907
	Portables: 0	Portables: 0	Portables: 0

Appendix 1, Page 31 File: OZ/OPA 21-14 W11

Date: 2023/05/19

The Dufferin-Peel Catholic District School Board

Student Yield	School Accommodation	
10 Kindergarten to Grade 8	St. Joseph (Streetsville)	St. Aloysius Gonzaga Catholic
5 Grade 9 to Grade 12	Catholic Elementary School	Secondary School
	Enrolment: 293	Enrolment: 1732
	Capacity: 473	Capacity: 1656
	Portables: 1	Portables: 0

6. Community Questions and Comments

A virtual community meeting was held by former Ward 11 Councillor, George Carlson, on November 2, 2021, and was attended by one member of the public.

A statutory public meeting was held at the April 19, 2022 Planning and Development Committee meeting.

The following comments made by the community at both the virtual meeting and the statutory public meeting, as well as any others raised at the public meeting for the revised development proposal will be addressed in the Recommendation Report, which will come at a later date.

- Will James Street and Queen Street be signalized to accommodate this development?
- Will this proposal increase traffic congestion?
- Does the proposed development consider the amount of left turn traffic queuing on Queen Street?
- Are the proposed accesses on Queen Street acceptable to the City?
- Will the proposed development result in an increase in noise and light pollution?
- How will snow removal be accommodated?
- How will the development fit into the existing character and lot fabric of the area?
- Will there be any negative overlook conditions created by the proposed development?

Appendix 1, Page 32 File: OZ/OPA 21-14 W11

Date: 2023/05/19

7. Development Issues

The following is a summary of comments from agencies and departments regarding the applications:

Agency / Comment Date	Comments
Region of Peel (May 1, 2023)	Planning: A Regional Official Plan amendment is not required to accommodate the local Official Plan amendment. The Region is pleased to advise that this proposed amendment is exempt from approval under the Planning Act by the Region of Peel.
	Regional staff have reviewed the Planning Justification Report (PJR), dated Feb 2023 and prepared by GSAI. We recognize that in response to City, Regional, and agency comments, a revised proposal has been prepared and the proposed development is now an 8-storey, mixed use structure. The PJR makes correct reference to the in-effect Regional Official Plan and the quoted policy language and numbering. The policy intent of planning intensification and complete communities remains consistent. Any further comments related to the PJR will be provided in future submissions.
	Servicing: Water servicing: An existing 300 mm (12 in.) diameter water main is located on Queen Street South. An existing 150 mm (6 in.) diameter water main is located on James Street and William Street. Servicing of this site may require municipal and/or private easements and the construction, extension, twinning and/or upgrading of municipal services.
	Sanitary servicing: An existing 250 mm (10 in.) diameter sanitary sewer is located on Queen Street South, James Street and William Street. Servicing of this site may require municipal and/or private easements and the construction, extension, twinning and/or upgrading of municipal services. This will be determined once the Legal review has been completed and the site servicing proposal is reviewed. The applicant shall verify the location of the existing service connections to the subject site.
	Prior to OPA/OZ approval, a satisfactory FSR is required. The revised Functional Servicing and Stormwater Management Report (FSR), prepared by Skira & Associates and dated December 9, 2022, has been reviewed and will be sent for modelling. Further comments will be provided directly to the consultant following modelling results under a separate cover.
	Prior to Site Plan approval, site servicing drawings will be required for review by Servicing Connections.
	Waste: The Waste Management Plan, prepared by Graziani + Corazza Architects and dated February 3, 2023 has been reviewed

Appendix 1, Page 33 File: OZ/OPA 21-14 W11 Date: 2023/05/19

Agency / Comment Date	Comments
	and all waste collection requirements have been satisfied in accordance with the Waste Collection Design Standards Manual. The Region will provide front-end collection of garbage and recyclable materials.
	Traffic: Landscaping, signs, fences, cranes, gateway features or any other encroachments are not permitted within the Region's easements and/or Right of Way limits. Cranes will not be permitted to swing over a Regional Road unless a crane swing licence has been granted.
	Public Health: Opportunities to provide pedestrian amenities can be explored at Site Plan stage.
	Housing: The applicant is encouraged to provide units at prices that are affordable to low- or moderate-income households and consistent with the definition of 'affordable housing' as outlined the 2022 Regional Official Plan and the 2020 Provincial Policy Statement, 2020. Information can be provided on affordability period (i.e., 25 years or more) of the proposed affordable units.
	As part of the applicant's contribution to the Peel-wide new housing unit target for affordability, the applicant may consider a contribution of units to the Region and/or a non-profit housing provider to be used for affordable housing. Regional staff would be interested in working with applicant to establish terms of such a contribution involving the Region of Peel and/or connecting the applicant with a non-profit housing provider. Where applicable, Regional staff would also be willing to discuss other potential options with the applicant and the City of Mississauga to support affordable housing, such as off-site contributions or financial contributions through applicable housing initiatives.
	The applicant is encouraged to include units of all sizes that are affordable to moderate income households.
	There is opportunity for the applicant to demonstrate a stronger contribution towards the rental housing target and review opportunities for purpose-built rental apartment units. The applicant should explore all available funding sources to support affordable rental housing, such as the Canadian Mortgage and Housing Corporation Rental Construction Financing Initiative and Canada Mortgage and Housing Corporation Affordable Housing Innovation Fund.
Dufferin-Peel Catholic District School Board (November 30, 2021)	This school board is satisfied with the provision of educational facilities for the catchment area in which the subject application is located. The City of Mississauga school accommodation condition need note be applied.
()	The Board requests that the following conditions be fulfilled prior to the final approval of the zoning by-law:
	That the applicant shall agree in the Development and/or Subdivision Agreement to include the following warning clauses in all offers of purchase and sale of residential lots:

Appendix 1, Page 34 File: OZ/OPA 21-14 W11 Date: 2023/05/19

Agency / Comment Date	Comments
	(a) "Whereas, despite the best efforts of the Dufferin-Peel Catholic District School Board, sufficient accommodation may not be available for all anticipated students from the area, you are hereby notified that students may be accommodated in temporary facilities and/or bussed to a school outside of the neighbourhood, and further, that students may later be transferred to the neighbourhood school."
	(b) "That the purchasers agree that for the purpose of transportation to school, the residents of the subdivision shall agree that children will meet the bus on roads presently in existence.
Peel District School Board (December 8, 2021)	This school board requires the inclusion of the following conditions in the applicable Agreement:
(2 6 6 6 7 6 7 7 7 7 7 7 7 7 7 7 7 7 7 7	The Peel District School Board requires that the following clause be placed in any agreement of purchase and sale and entered into with respect to any lots on this plan, within a period of five years from the date of registration of the development agreement.
	(a) "Whereas, despite the efforts of the Peel District School Board, sufficient accommodation may not be available for all anticipated students in the neighbourhood schools, you are hereby notified that some students may be accommodated in temporary facilities or bused to schools outside of the area, according to the Board's Transportation Policy. You are advised to contact the School Accommodation department of the Peel District School Board to determine the exact schools."
	(b) "The purchaser agrees that for the purposes of transportation to school the residents of the development shall agree that the children will meet the school bus on roads presently in existence or at another designated place convenient to the Board."
	Signage - The developer shall agree to erect and maintain signs at the entrances to the development which shall advise prospective purchasers that due to present school facilities, some of the children from the development may have to be accommodated in temporary facilities or bused to schools, according to the Peel District Board's Transportation Policy.
City Community Services Department – Park Planning Section (December 22, 2021)	In comments dated December 22, 2021, the Community Service Department notes that the subject site is near City owned lands identified as Frank Dowling Park (P-115), which is zoned Open Space/Greenlands. This park is approximately 1.5 hectares (3.7 acres) in size and provides a variety of open space opportunities such as a community playground, picnic area, baseball diamond and trails.
	Prior to the issuance of building permits, for each lot or block, cash-in-lieu for parkland or other public recreational purposes is required pursuant to Section 42 of the <i>Planning Act</i> and in accordance with the City's Policies and By-laws.
City Transportation and Works Department (May 5, 2023)	Technical reports and drawings have been submitted and are under review to ensure that engineering matters related to noise, grading, servicing, stormwater management, traffic and environmental compliance can be satisfactorily addressed to confirm the feasibility of the project, in accordance with City requirements.
	Based on a review of the materials submitted to date, the owner has been requested to provide additional technical details and revisions prior to the City making a recommendation on the application, as follows:
	Stormwater A Functional Servicing & Stormwater Management Report, prepared by Skira & Associates Ltd., dated December 9, 2022,

Appendix 1, Page 35 File: OZ/OPA 21-14 W11 Date: 2023/05/19

Agency / Comment Date	Comments
	was submitted in support of the current development proposal. The purpose of the report is to evaluate the proposed development impact on the municipal drainage system (e.g. storm sewers, watercourses, etc.) and to mitigate the quality and quantity impacts of stormwater run-off generated from the site.
	The report indicates that an increase in stormwater runoff will occur with the redevelopment of the site. In order to mitigate the change in impervious areas from the proposed development and/or impact to the receiving municipal drainage system, on-site stormwater management controls for the post-development discharge is required.
	The applicant is proposing to construct new storm sewers to service the development lands, with an outlet to existing municipal storm infrastructure located on William St and Queen St S. The applicant has demonstrated a satisfactory stormwater servicing concept. Irrigation is also being pursued onsite.
	Further details related to the onsite management controls required to meet the water balance criteria, as well as an overall refinement of the stormwater management plan, can be addressed through the Site Plan process.
	Traffic Two Transportation Impact Study (TIS) submissions were provided by NexTrans Consulting Engineers in support of the proposed development. Based on the information provide to date, staff are not satisfied and require the TIS to be updated with additional information and clarification.
	 The applicant is required to provide the following as part of subsequent submissions: an updated TIS addressing all staff comments; updated drawings showing the future property addressing the required road widening required to achieve the ultimate 15.0 metre (49.2 ft.) right-of-way on James Street as identified in the Official Plan; and, a response matrix addressing traffic concerns from the community related to the proposed development.
	Environmental Compliance A Phase One Environmental Site Assessment (ESA), dated August 12, 2020 and a Phase Two ESA, dated November 12, 2020, both prepared by Bruce A. Brown Associates Limited were submitted in support of the proposed development. The purpose of these documents is to identify if actual or potential environmental sources of contamination may be present in soil or groundwater as a result of current or former activities on the site, to determine if further investigation or remediation is required.
	Based on the information received to date, staff are not satisfied and additional information and documentation is required.
	In addition, as the land use is changing from a less sensitive to a more sensitive use, a Record of Site Condition (RSC) is required to be filed in accordance with O. Reg. 153/04 prior to enactment of the rezoning by-law. A copy of the RSC and all supporting documentation must be provided to the City once it has been acknowledged by the Ontario Ministry of the Environment, Conservation and Parks
	Noise and Vibration

Appendix 1, Page 36 File: OZ/OPA 21-14 W11

Date: 2023/05/19

Agency / Comment Date	Comments	
	A Noise Feasibility Study prepared by HCG Engineering, dated January 25, 2023, was submitted in support of the current development proposal. The study evaluates the potential impact to and from the development, and recommends mitigation measures to reduce any negative impacts. Primary noise sources that may have an impact on the development include road traffic and the adjacent railway corridor and nearby rail yard.	
	The applicant is proposing a Class 4 noise designation, which allows for higher daytime and nighttime sound level limits than would otherwise be permitted in relation to a noise sensitive land use, such as residential dwellings and associated outdoor living areas. The impact of such higher levels is mitigated by specified noise control measures. If deemed appropriate, the Class 4 designation will require approval from Council.	
	The applicant is required to further update the noise assessment to address staff comments, and to confirm the final noise mitigation measures. The details related to noise mitigation requirements will be further addressed through the Site Plan and Building Permit processes.	
	A Preliminary Environmental Noise and Vibration Report, prepared by Jade Acoustics, and dated September 2, 2021, was received for review. The study concluded that no ground-borne vibration impacts were measured as a result of passing GO Trains, however, no freight trains passbys were recorded at the time of study. The report is to be updated to include additional ground-borne vibration measurements and confirm if any mitigation measures are required.	
	Engineering Plans/Drawings As part of the current development proposal, the applicant has also submitted a Derailment Protection Report, prepared by JSW Associates, dated November 30, 2022. The report concludes that the site will be protected by a principal protection feature in the form of a crash wall, which will be integrated into the parking structure.	
	The applicant has also submitted a number of technical plans and drawings, which are to be revised as part of subsequent submissions, in accordance with City standards. It should be noted that an 'H' Holding Zone provision will be required to finalize the Development Agreement and to address any required municipal infrastructure works.	
Other City Departments and External Agencies	The following City Departments and external agencies offered no objection to these applications provided that all technical matters are addressed in a satisfactory manner:	
	 Alectra Utilities City of Mississauga – Fire and Emergency Services City of Mississauga – Parks and Forestry – Arborist (Private Property, City Property, Streetscape) City of Mississauga – City Planning Strategies (Housing, Parking) City of Mississauga – Heritage City of Mississauga – Public Art City of Mississauga – Economic Development Bell Canada Canada Post Canadian National Railway 	
	- Canadian Pacific Railway	

Appendix 1, Page 37 File: OZ/OPA 21-14 W11

Date: 2023/05/19

Agency / Comment Date	Comments
	- Credit Valley Conservation
	- CS Viamonde
	- Enbridge
	- Metrolinx
	- Rogers Cable
	- Trillium Health Partners

Development Requirements

There are engineering matters including: grading, environmental, acoustical, servicing and stormwater management that will require the applicant to enter into agreements with the City. Prior to any development proceeding on-site, the City will require the submission and review of an application for site plan approval.

8. Community Benefits Charge

Schedule 17 of Bill 197, COVID-19 Economic Recovery Act, 2020, amended the Planning Act. The Section 37 Height/Density Bonus provisions are replaced with the Community Benefit Charge (CBC) provisions, implemented by a CBC By-law passed by Council. Section 37 of the Planning Act now allows municipalities to impose a CBC on land to fund costs related to growth. Funds collected under CBC will be to fund projects City-wide and Council will be requested at budget time each year to spend or allocate CBC funds to specific projects in accordance with the CBC Strategy and Corporate Policy.

In response to this legislative change, Council passed the City's new CBC By-law on June 22, 2022, which will be administered by the Corporate Services Department, Finance Division. The by-law specifies to which types of development and redevelopment the charge applies, the amount of the charge, exemptions and timing of charge payment. The CBC is 4% of the value of the land. A land appraisal is required in order to determine the applicable CBC in each case.

As the subject proposal is more than 5 storeys and contains 10 or more residential units in total, the CBC is applicable and will be payable at the time of first building permit.

9. Next Steps

Based on the comments received and the applicable Mississauga Official Plan policies, the following matters will have to be addressed:

- Is the proposed development compatible with the existing and planned character of the area?
- Is the proposed building height appropriate?

Appendix 1, Page 38 File: OZ/OPA 21-14 W11 Date: 2023/05/19

- Is the applicants request for a Class 4 Noise area appropriate? Are the noise attenuation measures acceptable?
- Is the configuration of the site layout, including internal road network and building envelope, appropriate?
- Does the site allow for an eventual and logical redevelopment of adjacent properties?
- Are the proposed zoning by-law exception and parking standards appropriate?

Upon satisfying the requirements of various City departments and external agencies, the Planning and Building Department will bring forward a recommendation report to a future Planning and Development Committee meeting. It is at this meeting that the members of the Committee will make a decision on the applications.

Appendix 1 Information Report 2